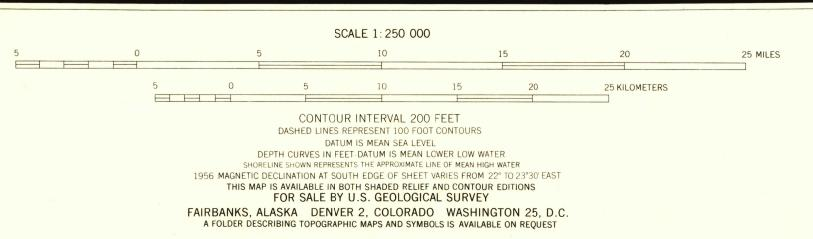
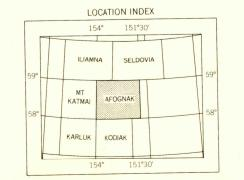


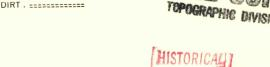
HYDROGRAPHY COMPILED FROM USC&GS CHARTS 8502 (1:969,761 SCALE), 8532, 8533, 8534, 8556, AND 8573 (1:20,000 SCALE) (1952-1956) COMPILED IN 1956 FROM U.S. GEOLOGICAL SURVEY 1:63,360 SERIES MAPS SURVEYED 1951 AND 1952. BARREN ISLANDS TOPOGRAPHY FROM AERIAL PHOTOGRAPHS BY MULTIPLEX METHODS 1956 UNIVERSAL TRANSVERSE MERCATOR PROJECTION, ZONE 5 1927 NORTH AMERICAN DATUM

UNCHECKED ELEVATIONS ARE SHOWN IN BROWN AND BLUE





ROAD CLASSIFICATION UNIMPROVED DIRT . ========



AFOGNAK, ALASKA N5800-W15130/60X150 Historical File Topographic Division

SEP 27 1957 2140

- USGS Historical Tile

Topographic Division