

MAPPED, EDITED, AND PUBLISHED BY THE GEOLOGICAL SURVEY CONTROL BY USGS AND NOS/NOAA

COMPILED IN 1963 FROM U. S. GEOLOGICAL SURVEY 1:63,360-SCALE MAPS, SURVEYED 1949, 1950, 1955 AND 1959. REVISED IN PART FROM AERIAL PHOTOGRAPHS TAKEN 1981. MAP NOT FIELD CHECKED

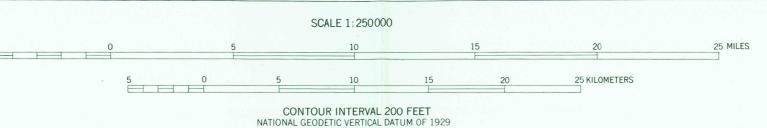
PROJECTION AND 10,000-METER GRID TICKS SHOWN IN BLUE:
UNIVERSAL TRANSVERSE MERCATOR, ZONE 6
100,000-FOOT GRID TICKS BASED ON ALASKA COORDINATE SYSTEM, ZONE 3
1927 NORTH AMERICAN DATUM. TO PLACE ON THE PREDICTED NORTH
AMERICAN DATUM 1983 MOVE THE PROJECTION LINES 54 METERS NORTH
AND 114 METERS FAST AND 114 METERS EAST

GRAY LAND LINES REPRESENT UNSURVEYED AND UNMARKED LOCATIONS PREDETERMINED BY THE BUREAU OF LAND MANAGEMENT FOLIOS CR-3 AND CR-4, COPPER RIVER MERIDIAN AND F-9, FAIRBANKS MERIDIAN

SWAMPS, AS PORTRAYED, INDICATE ONLY THE WETTER AREAS, USUALLY OF LOW RELIEF, AS INTERPRETED FROM AERIAL PHOTOGRAPHS

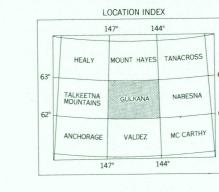
FEDERAL RESERVATION BOUNDARIES ESTABLISHED BY THE ALASKA NATIONAL INTEREST LANDS CONSERVATION ACT, PL 96-487, DEC. 2, 1980 ARE SHOWN AS


COMPILED BY THE ADMINISTERING AGENCIES THERE MAY BE PRIVATE INHOLDINGS WITHIN THE BOUNDARIES OF THE NATIONAL OR STATE RESERVATIONS SHOWN ON THIS MAP



1985 MAGNETIC DECLINATION AT SOUTH EDGE OF SHEET VARIES FROM 27° TO 28°30' EAST FOR SALE BY U.S. GEOLOGICAL SURVEY, P.O. BOX 25286, DENVER, COLORADO 80225

A FOLDER DESCRIBING TOPOGRAPHIC MAPS AND SYMBOLS IS AVAILABLE ON REQUEST





GULKANA, ALASKA 62144-A1-TF-250 1959 MINOR REVISION 1985

