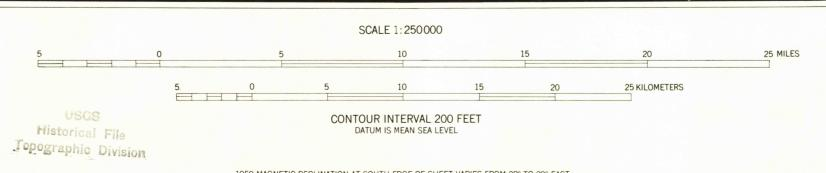


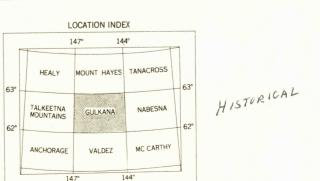
MAPPED, EDITED, AND PUBLISHED BY THE GEOLOGICAL SURVEY CONTROL BY USGS AND USC&GS

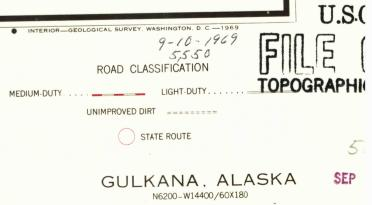
COMPILED IN 1963 FROM U.S. GEOLOGICAL SURVEY 1: 63,360 SERIES MAPS, SURVEYED 1949–1950, 1955,AND 1959. MAP NOT FIELD CHECKED UNIVERSAL TRANSVERSE MERCATOR PROJECTION. 1927 NORTH AMERICAN DATUM 100,000-F00T GRID BASED ON ALASKA COORDINATE SYSTEM, ZONE 3 10,000-METER UNIVERSAL TRANSVERSE MERCATOR GRID TICKS ZONE 6, SHOWN IN BLUE

GRAY LAND LINES REPRESENT UNSURVEYED AND UNMARKED LOCATIONS PREDETERMINED BY THE BUREAU OF LAND MANAGEMENT FOLIOS CR-3 AND CR-4, COPPER RIVER MERIDIAN AND F-9, FAIRBANKS MERIDIAN SWAMPS AS PORTRAYED, INDICATE ONLY THE WETTER AREAS, USUALLY OF LOW RELIEF, AS INTERPRETED FROM AERIAL PHOTOGRAPHS



1959 MAGNETIC DECLINATION AT SOUTH EDGE OF SHEET VARIES FROM 28° TO 29° EAST THIS MAP IS AVAILABLE IN BOTH SHADED RELIEF AND CONTOUR EDITIONS FOR SALE BY U.S. GEOLOGICAL SURVEY FAIRBANKS, ALASKA 99701, DENVER, COLORADO 80225 OR WASHINGTON, D. C. 20242
A FOLDER DESCRIBING TOPOGRAPHIC MAPS AND SYMBOLS IS AVAILABLE ON REQUEST





ALASKA

TOPOGRAPHIC SERIES

Historical Topographic