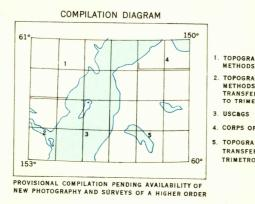


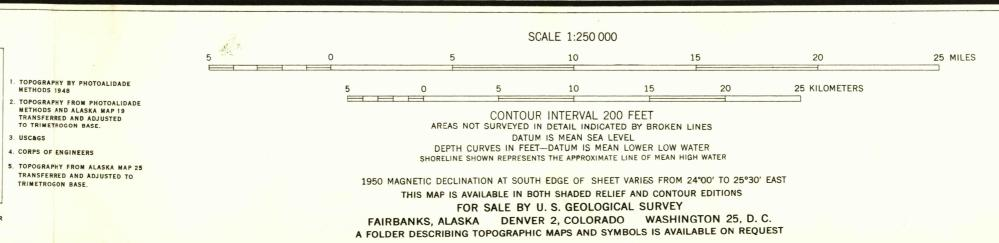
MAPPED BY THE GEOLOGICAL SURVEY AND ARMY MAP SERVICE EDITED AND PUBLISHED BY THE GEOLOGICAL SURVEY CONTROL AND COASTAL DATA BY USC&GS

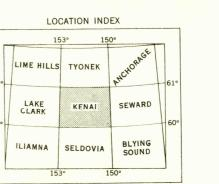
CONTROL AND COASTAL DATA BY USC&GS

CULTURE AND DRAINAGE IN PART COMPILED FROM TRIMETROGON PHOTOGRAPHY, 1941. TOPOGRAPHY COMPILED FROM ORIGINAL SURVEYS OF THE GEOLOGICAL SURVEY AND OTHER OFFICIAL SOURCES, 1898–1928, SUPPLEMENTED BY STEREOPHOTO-GRAMMETRIC (PHOTOALIDADE AND MULTIPLEX) COMPILATION, 1942–1944

POLYCONIC PROJECTION. 1927 NORTH AMERICAN DATUM
DASHED LAND LINES INDICATE APPROXIMATE LOCATION







ROAD CLASSIFICATION 5925

ALL WEATHER ROADS DRY WEATHER ROADS

HARD SURFACE NONE IMPROVED DIRT UNIMPROVED DIRT UNIMPROVED DIRT.

TRAILS\_\_\_\_\_



KENAI, ALASKA N6000-W15000/60×180

