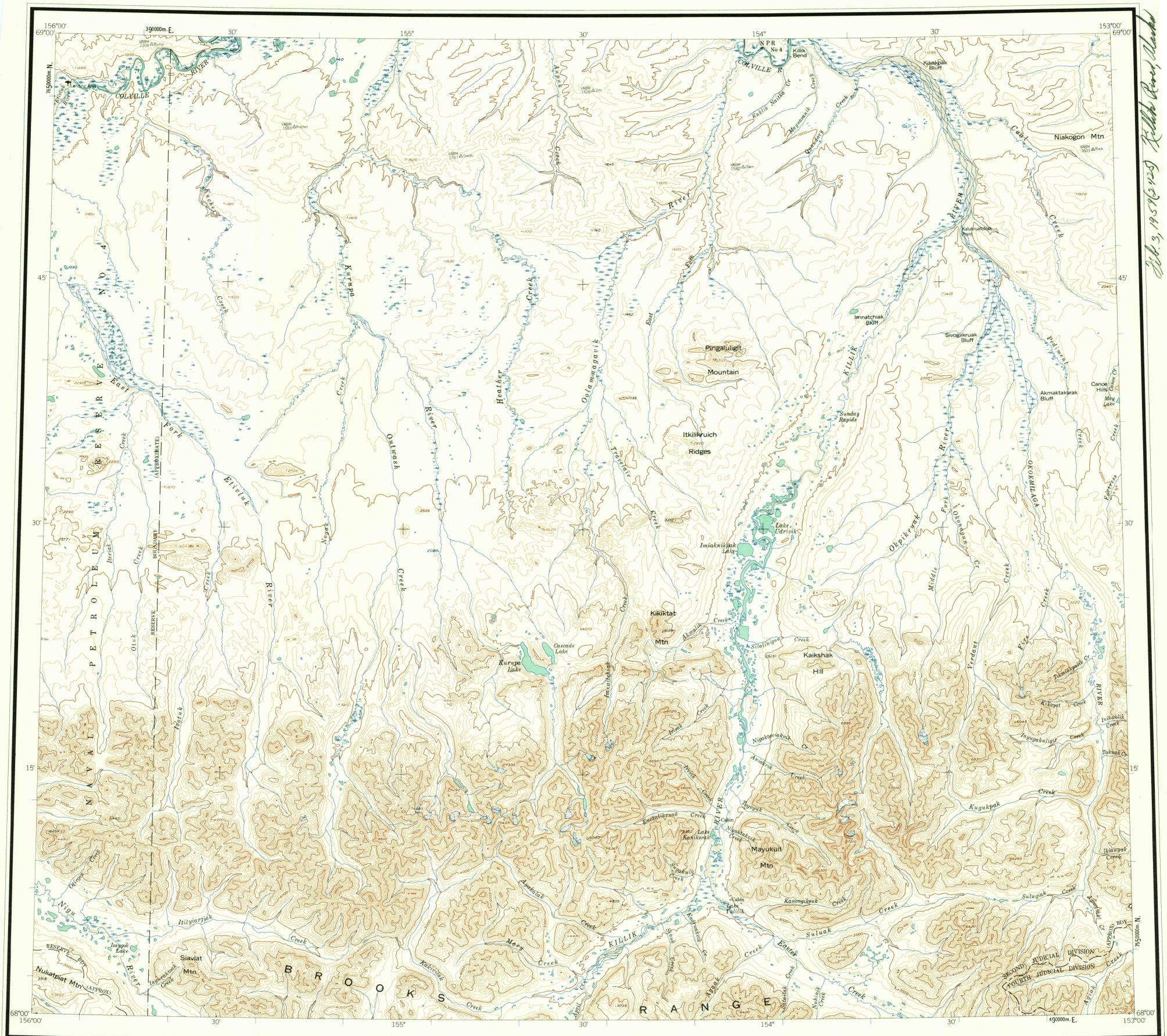
UNITED STATES DEPARTMENT OF THE INTERIOR GEOLOGICAL SURVEY

KILLIK RIVER

ALASKA TOPOGRAPHIC SERIES



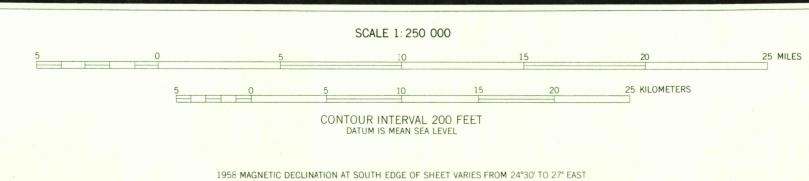
## MAPPED, EDITED, AND PUBLISHED BY THE GEOLOGICAL SURVEY

## CONTROL BY USGS AND USC&GS

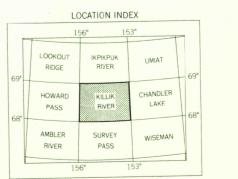
TOPOGRAPHY FROM AERIAL PHOTOGRAPHS BY PHOTOGRAMMETRIC METHODS 1957. AERIAL PHOTOGRAPHS TAKEN 1955, FIELD ANNOTATED 1956. MAP NOT FIELD CHECKED

UNIVERSAL TRANSVERSE MERCATOR PROJECTION 1927 NORTH AMERICAN DATUM 100CO-METER UNIVERSAL TRANSVERSE MERCATOR GRID TICKS, ZONE 5, SHOWN IN BLUE

UNCHECKED ELEVATIONS ARE SHOWN IN BROWN AND BLUE



THIS MAP IS AVAILABLE IN BOTH SHADED RELIEF AND CONTOUR EDITIONS FOR SALE BY U.S. GEOLOGICAL SURVEY FAIRBANKS, ALASKA DENVER 2, COLORADO WASHINGTON 25, D.C. A FOLDER DESCRIBING TOPOGRAPHIC MAPS AND SYMBOLS IS AVAILABLE ON REQUEST



ROAD CLASSIFICATION

NGTON, D.C.-1959-NS

NO ROADS OR TRAILS IN THIS AREA



N6800-W15300/60X180

USCS 1956 Historical File Topographic Division

INTERIOR-GEOLOGICAL SURVEY, WASH M R 5116