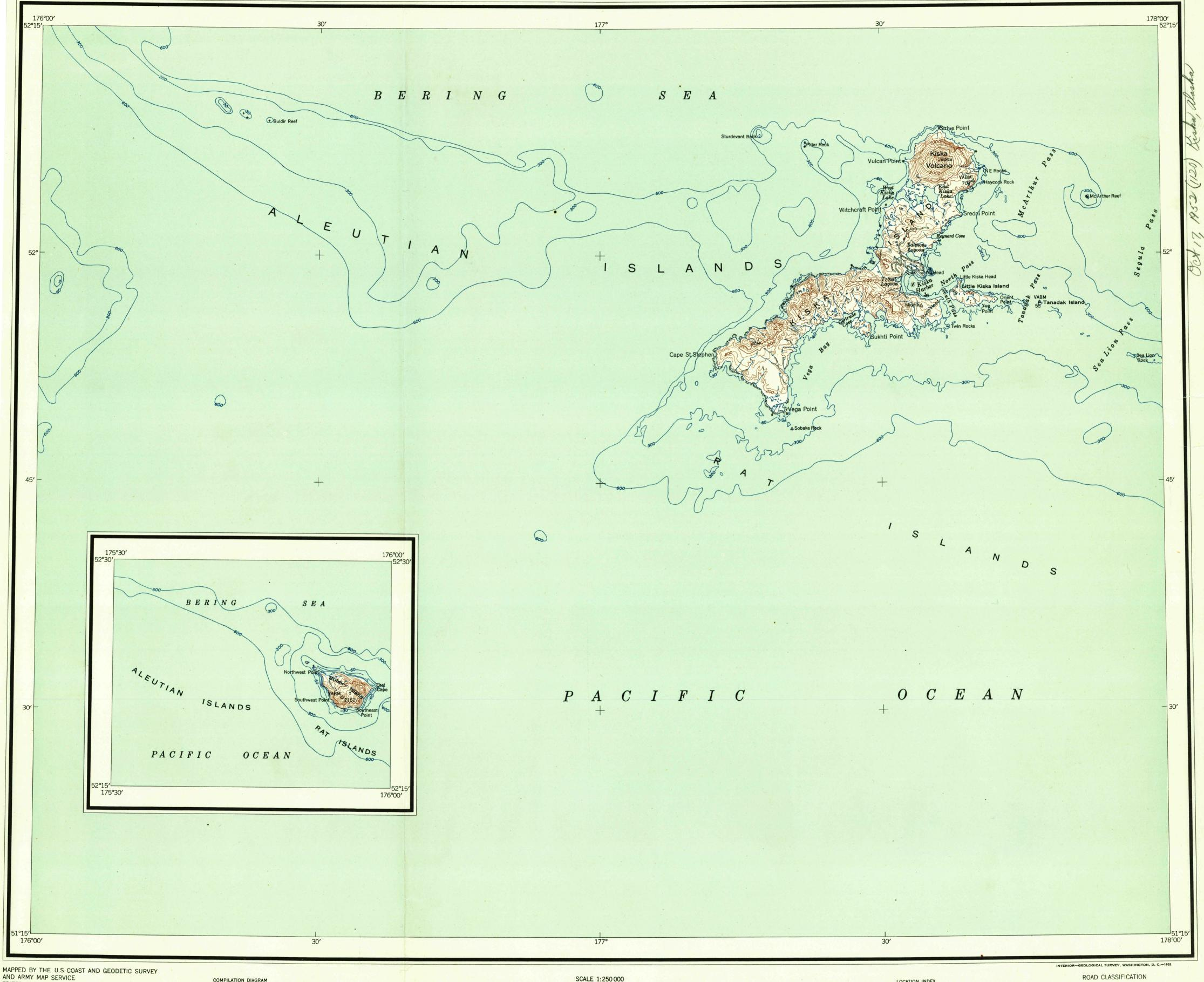
FILE COPY
Improction and Editing.

ALASKA RECONNAISSANCE TOPOGRAPHIC SERIES THIRD JUDICIAL DIVISION

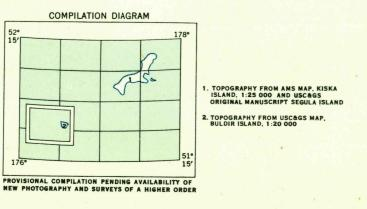


AND ARMY MAP SERVICE
EDITED AND PUBLISHED BY THE GEOLOGICAL SURVEY
CONTROL BY USC&GS AND U.S. NAVY
HYDROGRAPHY COMPILED FROM USC&GS ORIGINAL
MANUSCRIPT SEGULA ISLAND

TOPOGRAPHY FROM AERIAL PHOTOGRAPHS BY MULTIPLEX AND READING PLOTTER METHODS AERIAL PHOTOGRAPHS TAKEN 1935-1947 UNIVERSAL TRANSVERSE MERCATOR PROJECTION, ZONE 60 1927 NORTH AMERICAN DATUM

ENTIRE AREA WITHIN THE ALEUTIAN ISLANDS

NATIONAL WILDLIFE REFUGE



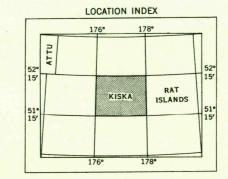
SCALE 1:250 000

O 5 10 15 20 25 MILES

5 0 5 10 15 20 25 KILOMETERS

CONTOUR INTERVAL 200 FEET
DATUM IS MEAN SEA LEVEL
DEPTH CURVES IN FEET-DATUM IS MEAN LOWER LOW WATER
SHORELINE SHOWN REPRESENTS THE APPROXIMATE LINE OF MEAN HIGH WATER

1951 MAGNETIC DECLINATION AT SOUTH EDGE OF SHEET VARIES FROM 4°30′ TO 5°30′ EAST
THIS MAP IS AVAILABLE IN BOTH SHADED RELIEF AND CONTOUR EDITIONS
FOR SALE BY U. S. GEOLOGICAL SURVEY, FEDERAL CENTER, DENVER, COLORADO OR WASHINGTON 25, D. C.
A FOLDER DESCRIBING TOPOGRAPHIC MAPS AND SYMBOLS IS AVAILABLE ON REQUEST



ROAD CLASSIFICATION

ALL WEATHER ROADS DRY WEATHER ROADS

HARD-SURFACE......NONE IMPROVED DIRT......NONE

TRAILS......NONE

KISKA, ALASKA N5115-E17800/60X120

USCS
Historical File
Topographic Division

5115-E17800/60X1 **1951**