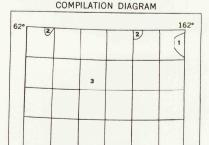

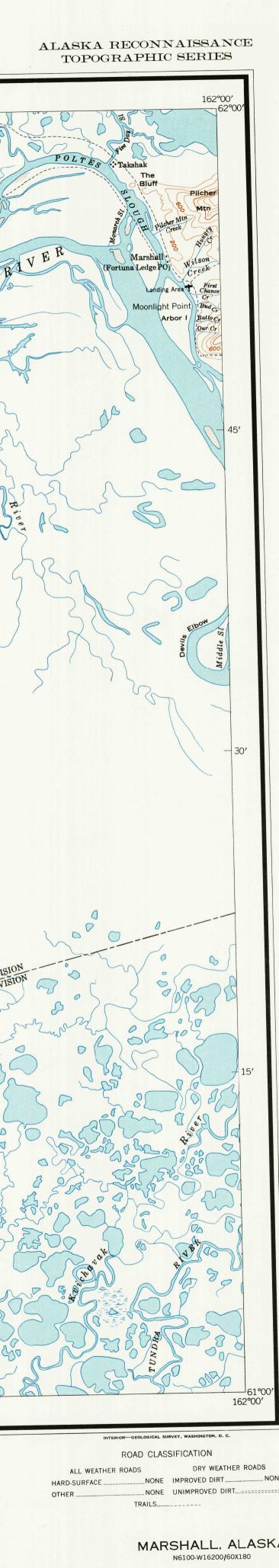


CONTROL BY USAF





 1	65° 16	2°	-
BLACK	KWIGUK	HOLY CROSS	62
HOOPER BAY	MARSHALL	RUSSIAN	61
NUNIVAK ISLAND	BAIRD	BETHEL	



FOR SALE BY U.S. GEOLOGICAL SURVEY, FEDERAL CENTER, DENVER, COLORADO OR WASHINGTON 25, D. C. A FOLDER DESCRIBING TOPOGRAPHIC MAPS AND SYMBOLS IS AVAILABLE ON REQUEST

EDITION OF 1951