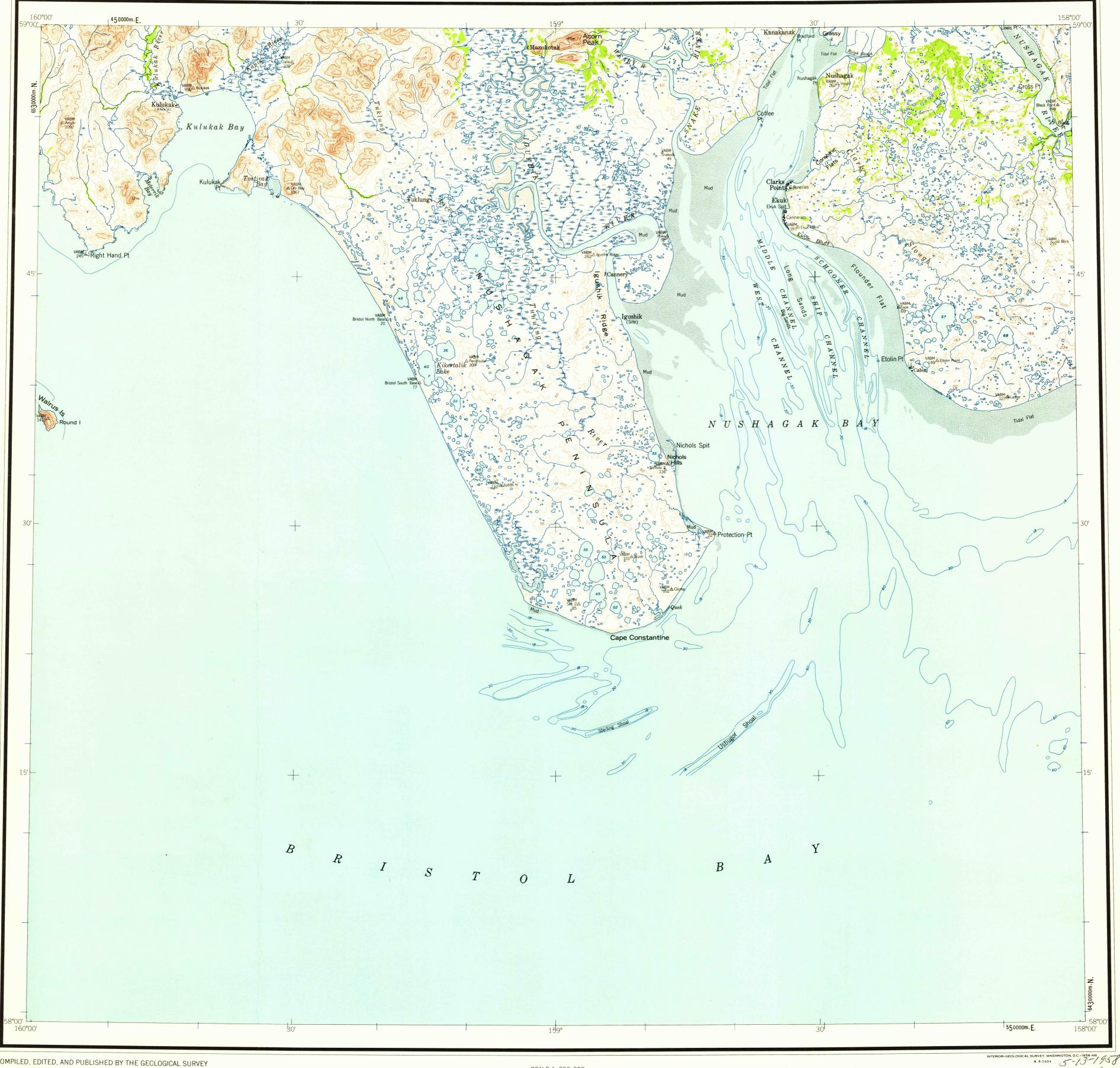
TOPOGRAPHIC SERIES THIRD JUDICIAL DIVISION

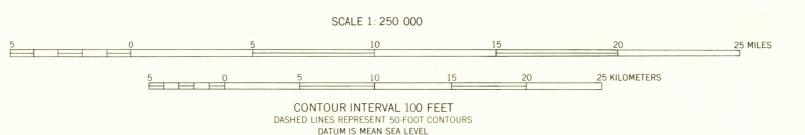


COMPILED, EDITED, AND PUBLISHED BY THE GEOLOGICAL SURVEY CONTROL BY USC&GS

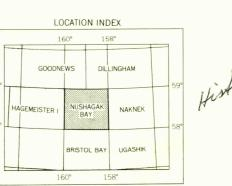
COMPILED IN 1957 FROM 1:63 360 SERIES MAPS, SURVEYED 1946-1950 BY U. S. COAST AND GEODETIC SURVEY, AND FROM ARMY MAP SERVICE 1:50 000 SERIES MAPS, SURVEYED 1951

HYDROGRAPHY COMPILED FROM USC&GS CHARTS 8802 (1956), 9050 (1943), AND 9052 (1952) UNIVERSAL TRANSVERSE MERCATOR PROJECTION 1927 NORTH AMERICAN DATUM 10,000-METER UNIVERSAL TRANSVERSE MERCATOR GRID TICKS, ZONE 4, SHOWN IN BLUE

UNCHECKED ELEVATIONS ARE SHOWN IN BROWN AND BLUE



DATUM IS MEAN SEA LEVEL DEPTH CURVES IN FEET DATUM IS MEAN LOWER LOW WATER SHORELINE SHOWN REPRESENTS THE APPROXIMATE LINE OF MEAN HIGH WATER 1957 MAGNETIC DECLINATION AT SOUTH EDGE OF SHEET VARIES FROM 19° TO 20° EAST THIS MAP IS AVAILABLE IN BOTH SHADED RELIEF AND CONTOUR EDITIONS FOR SALE BY U.S. GEOLOGICAL SURVEY FAIRBANKS, ALASKA DENVER 2, COLORADO WASHINGTON 25, D.C. A FOLDER DESCRIBING TOPOGRAPHIC MAPS AND SYMBOLS IS AVAILABLE ON REQUEST



ROAD CLASSIFICATION TRAILS _____

NUSHAGAK BAY, ALASKA N5800-W15800/60X120

1951