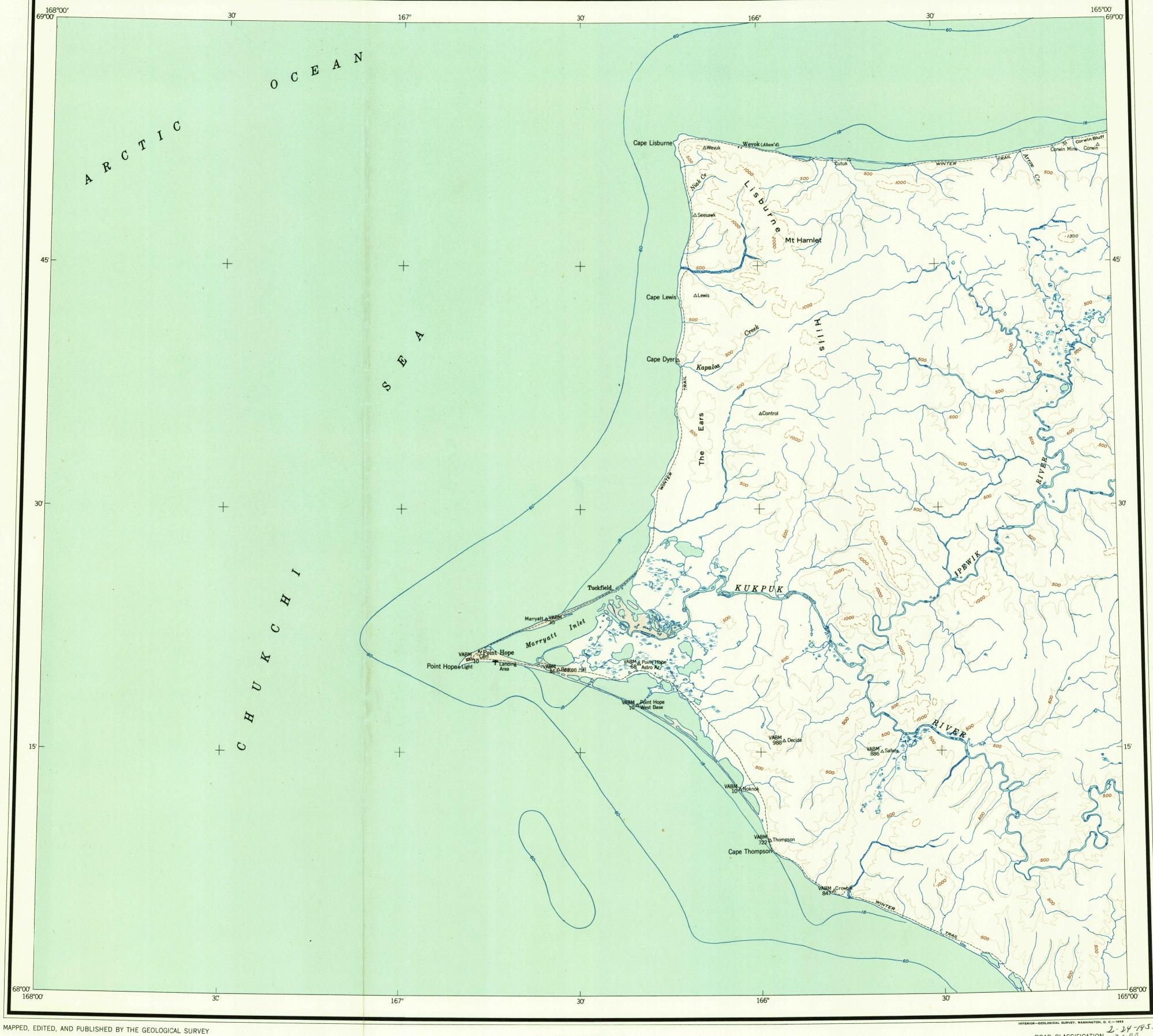
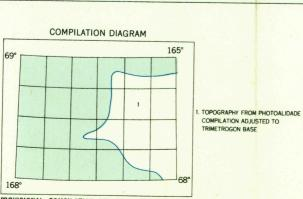
Historica

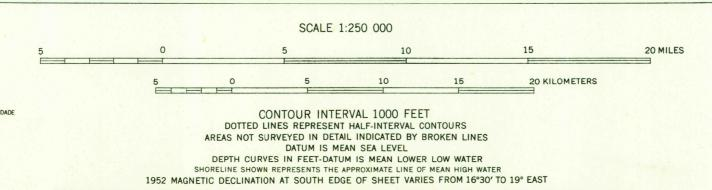
Topographic



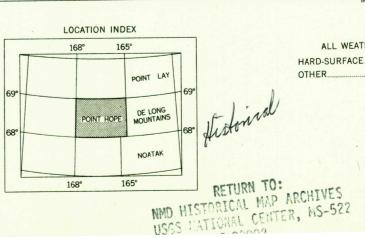
CONTROL BY USC&GS HYDROGRAPHY COMPILED FROM USC&GS CHART 9400 (1:1 587 870 SCALE) TOPOGRAPHY COMPILED BY STEREOPHOTOGRAMMETRIC

(PHOTOALIDADE) METHODS 1945 UNIVERSAL TRANSVERSE MERCATOR PROJECTION, ZONE 3 1927 NORTH AMERICAN DATUM





FOR SALE BY U. S. GEOLOGICAL SURVEY, FEDERAL CENTER, DENVER, COLORADO OR WASHINGTON 25, D. C. A FOLDER DESCRIBING TOPOGRAPHIC MAPS AND SYMBOLS IS AVAILABLE ON REQUEST



ROAD CLASSIFICATION 2080 ALL WEATHER ROADSNONE IMPROVED DIRT.....NONE HARD-SURFACE.....NONE UNIMPROVED DIRT.....NONE TRAILS

> POINT HOPE, ALASKA N6800-W16500/60X180

> > 1952