

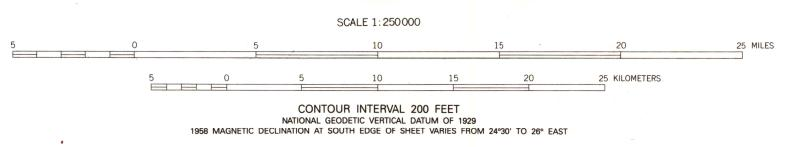
PRODUCED BY THE UNITED STATES GEOLOGICAL SURVEY CONTROL BY USGS AND NOS/NOAA

COMPILED IN 1963 FROM U.S. GEOLOGICAL SURVEY 1:63,360-SCALE MAPS, SURVEYED 1954 AND 1958. MAP NOT FIELD CHECKED

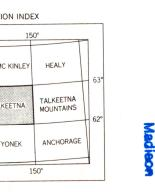
PROJECTION AND 100,000-FOOT GRID TICKS BASED ON ALASKA COORDINATE SYSTEMS, ZONES 4 AND 5 (TRANSVERSE MERCATOR) 10,000-METER UNIVERSAL TRANSVERSE MERCATOR GRID TICKS, ZONE 5, SHOWN IN BLUE. 1927 NORTH AMERICAN DATUM THE DIFFERENCE BETWEEN 1927 NORTH AMERICAN DATUM AND NORTH AMERICAN DATUM OF 1983 (NAD 83) FOR 7.5 MINUTE INTERSECTIONS IS GIVEN IN USGS BULLETIN 1875

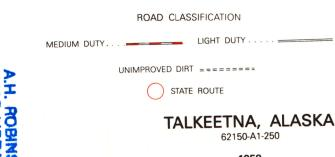
GRAY LAND LINES REPRESENT UNSURVEYED AND UNMARKED LOCATIONS PREDETERMINED BY THE BUREAU OF LAND MANAGEMENT FOLIOS S-2, S-3, SEWARD MERIDIAN AND F-10, F-11, FAIRBANKS MERIDIAN

SWAMPS, AS PORTRAYED, INDICATE ONLY WETTER AREAS, USUALLY OF LOW RELIEF, AS INTERPRETED FROM AERIAL PHOTOGRAPHS FEDERAL RESERVATION BOUNDARIES ESTABLISHED BY THE ALASKA NATIONAL INTEREST LANDS CONSERVATION ACT, PL96-487, DEC. 2, 1980, ARE SHOWN AS COMPLIED BY THE ADMINISTERING AGENCIES THERE MAY BE PRIVATE INHOLDINGS WITHIN THE BOUNDARIES OF THE NATIONAL OR STATE RESERVATIONS SHOWN ON THIS MAP



LOCATION INDEX MEDFRA MT MC KINLEY HEALY





STATE ROUTE TALKEETNA, ALASKA 62150-A1-250

MINOR REVISION 1967