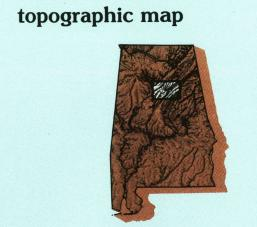
33086-E1-TM-100


Birmingham North ALABAMA

1:100 000-scale *metric*



30 X 60 MINUTE QUADRANGLE SHOWING

- Contours and elevations in meters
- Highways, roads and other manmade structures
- Water features
- Woodland areas
- Geographic names




Produced by the United States Geological Survey Compiled from USGS 1:24 000-scale and DMA 1:50 000-scale topographic maps dated 1970-1979. Planimetry revised from aerial photographs taken 1981 and other source data. Revised information not field checked. Map edited 1984 Projection and 10 000-meter grid, zone 16: Universal Transverse Mercator. 25 000-foot grid ticks based on Alabama coordinate

system, west and east zones
1927 North American Datum
To place on the predicted North American Datum 1983 move
the projection lines 9 meters south and 2 meters west There may be private inholdings within the boundaries of the National or State reservations shown on this map

CONTOUR INTERVAL 20 METERS NATIONAL GEODETIC VERTICAL DATUM OF 1929 ELEVATIONS SHOWN TO THE NEAREST METER

USGS NMD HISTORICAL MAP THIS MAP COMPLIES WITH NATIONAL MAP ACCURACY STANDARDS



DENVER, COLORADO 80225, OR RESTON, VIRGINIA 22092 AND U. S. TENNESSEE VALLEY AUTHORITY CHATTANOOGA, TENN. 37401 OR KNOXVILLE, TENN. 37902

Topographic Map Symbols

Primary highway, hard surface		
Secondary highway, hard surface		
Light duty road, principal street, hard or improved surface \ldots	***************************************	
Other road or street; trail		
Route marker: Interstate; U. S.; State		
Railroad: standard gage; narrow gage		.——
Bridge; overpass; underpass	+	 -
Tunnel: road; railroad		
Built up area; locality; elevation		• 155
Airport; landing field; landing strip	_	/-
National boundary		
State boundary		
County boundary		
National or State reservation boundary		
Land grant boundary		
U. S. public lands survey: range, township; section	-	
Range, township; section line: protracted		
Power transmission line; pipeline	- Company of the Comp	
Dam; dam with lock		-
Cemetery; building		
Windmill; water well; spring	ž o	an
Mine shaft; adit or cave; mine, quarry; gravel pit	□	× ×
Campground; picnic area; U. S. location monument	×	
Ruins; cliff dwelling	Lj	_
Distorted surface: strip mine, lava; sand		
Contours: index; intermediate; supplementary		
Bathymetric contours: index; intermediate		
Stream, lake: perennial; intermittent		
Rapids, large and small; falls, large and small	# CE	all alls
Area to be submerged; marsh, swamp		Ale,
land subject to controlled inundation: woodland		

A pamphlet describing topographic maps is available on request