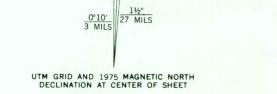



orthophotograph prepared from 1:76,000-scale aerial photograph taken December 1, 1975 Projection and 10,000-foot grid ticks: Alabama SCALE 1:24 000 1 12 0 1 MILE 1000 0 1000 2000 3000 4000 5000 6000 7000 FEET 1 .5 0 1 KILOMETER PRINCIPAL NUMBERED HIGHWAYS

coordinate system, (transverse Mercator) west zone 1000-meter Universal Transverse Mercator grid, zone 16. 1927 North American datum

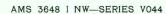
Photoimagery transformed by scanning techniques which may produce double or mismatched images; use the mean of image positions for map point



THIS MAP COMPLIES WITH NATIONAL MAP ACCURACY STANDARDS FOR SALE BY U. S. GEOLOGICAL SURVEY, RESTON, VIRGINIA 22092







This quadrangle area also covered by NW quarter of Autaugaville 1:62,500-scale topographic map