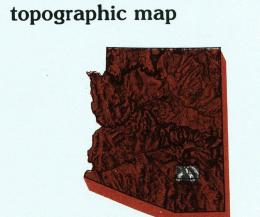


Mammoth

ARIZONA 1:100 000-scale *metric*



30 X 60 MINUTE QUADRANGLE


Contours and elevations in meters

 Highways, roads and other manmade structures

Water features

Woodland areas

Geographic names



Produced by the United States Geological Survey Compiled from USGS 1:24 000 and 1:62 500-scale topographic maps dated 1949–1972. Planimetry revised from aerial photographs taken 1983 and other source data Revised information not field checked

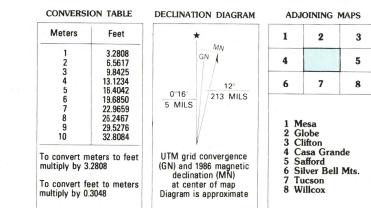
Map edited 1986

Projection and 10 000-meter grid, zone 12 Universal Transverse Mercator 25 000-foot grid ticks based on Arizona coordinate system, central and east zones. 1927 North American Datum To place on the predicted North American Datum 1983 move the projection lines 5 meters south and 61 meters east There may be private inholdings within the boundaries of the National or State reservations shown on this map

CONTOUR INTERVAL 50 METERS
NATIONAL GEODETIC VERTICAL DATUM OF 1929 ELEVATIONS SHOWN TO THE NEAREST METER

THIS MAP COMPLIES WITH NATIONAL MAP ACCURACY STANDARDS

FOR SALE BY U.S. GEOLOGICAL SURVEY, P.O. BOX 25286, DENVER, COLORADO, 80225



SED 3 0 2001

Topographic Map Symbols

Primary highway, hard surface		0.4.2000 0.000	(Section 1997)
Secondary highway, hard surface			
Light duty road, principal street, hard or improved surface			
Other road or street; trail			
Route marker: Interstate; U. S.; State		\bigcap	
Railroad: standard gage; narrow gage			$\overline{}$
Bridge; overpass; underpass	++	+	- -
Tunnel: road; railroad			
Built up area; locality; elevation			155
Airport; landing field; landing strip	an magadian m		
National boundary			
State boundary			_
County boundary			
National or State reservation boundary			
Land grant boundary			
U. S. public lands survey: range, township; section			
Range, township; section line: protracted		-	
Power transmission line; pipeline			
Dam; dam with lock		-	<u> </u>
Cemetery; building			
Windmill; water well; spring	ž	0	0-
Mine shaft; adıt or cave; mine, quarry; gravel pit	▼ →	$\stackrel{\checkmark}{\times}$	×
Campground; picnic area; U. S. location monument	X.	*	•
Ruins; cliff dwelling			Д
Distorted surface: strip mine, lava; sand			
Contours: index; intermediate; supplementary	/	_	
Bathymetric contours: index; intermediate	$\overline{}$		_
Stream, lake: perennial; intermittent	\sim	_	
Rapids, large and small; falls, large and small	3)+-
Area to be submerged; marsh, swamp			NIG-
Land subject to controlled inundation; woodland			
Scrub; mangrove		6.3463	f2 2
Orchard: vineward			

