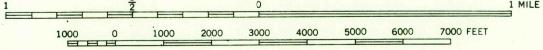


NORTH


AGNETIC

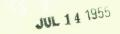
APPROXIMATE MEAN

DECLINATION, 1954



CONTOUR INTERVAL 40 FEET DATUM IS MEAN SEA LEVEL





2050