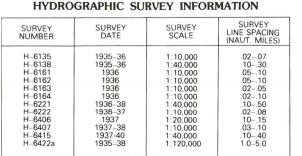
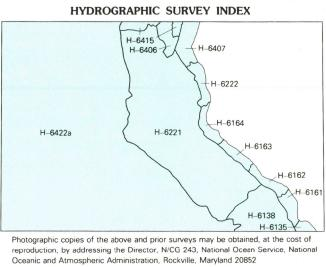


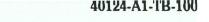
17

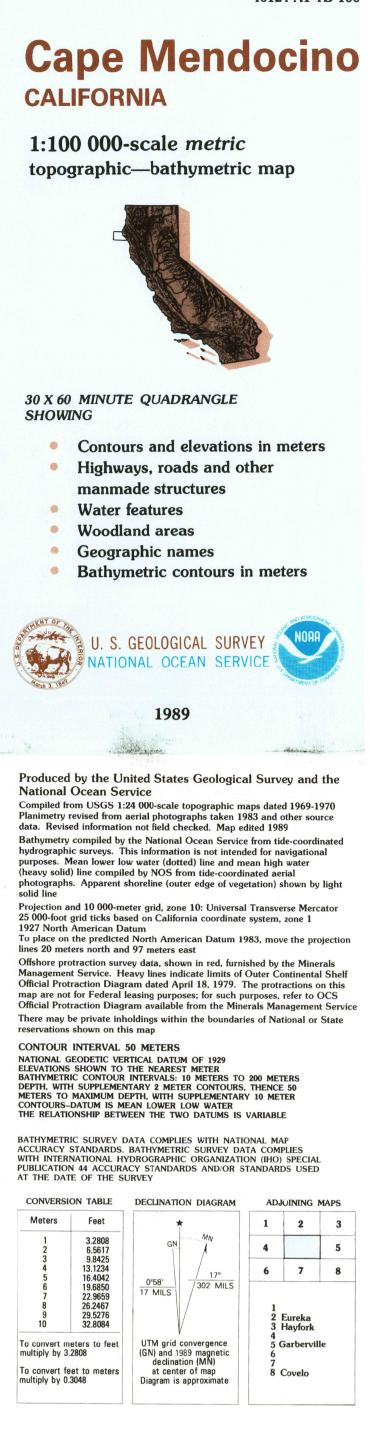






Ôct 0





## FOR SALE BY U.S. GEOLOGICAL SURVEY DENVER, COLORADO 80225, OR RESTON, VIRGINIA 22092 AND NATIONAL OCEAN SERVICE, ROCKVILLE, MARYLAND 20852

aphic	Мар	Symbols	

surface		No. of the local division of the local divis
rd surface		
al street, hard or improved surface		#ungerung up
rail		
te; U. S.; State	$\bigcap \Sigma$	$\frac{1}{2}$
; narrow gage		
erpass	+ (	<u></u>
	······	-+ <del>)</del> +
elevation		• 155
anding strip	sommaget Becom	antenna canana
anding strip		/
vation boundary	_ · · ·	
ey: range, township; section		
on line: protracted		
e; pipeline		
spring	Ճ ∘	0
e; mine, quarry; gravel pit		☆ ×
ea; U. S. location monument	*	<b>A</b>
	L	
mine, lava; sand		
nediate; supplementary		
index; intermediate		
; intermittent	$\sim$	$\sim$
; falls, large and small	The second	Dr
marsh, swamp		alle alle
led inundation; woodland		
		Strate 2

A pamphlet describing topographic maps is available on request

