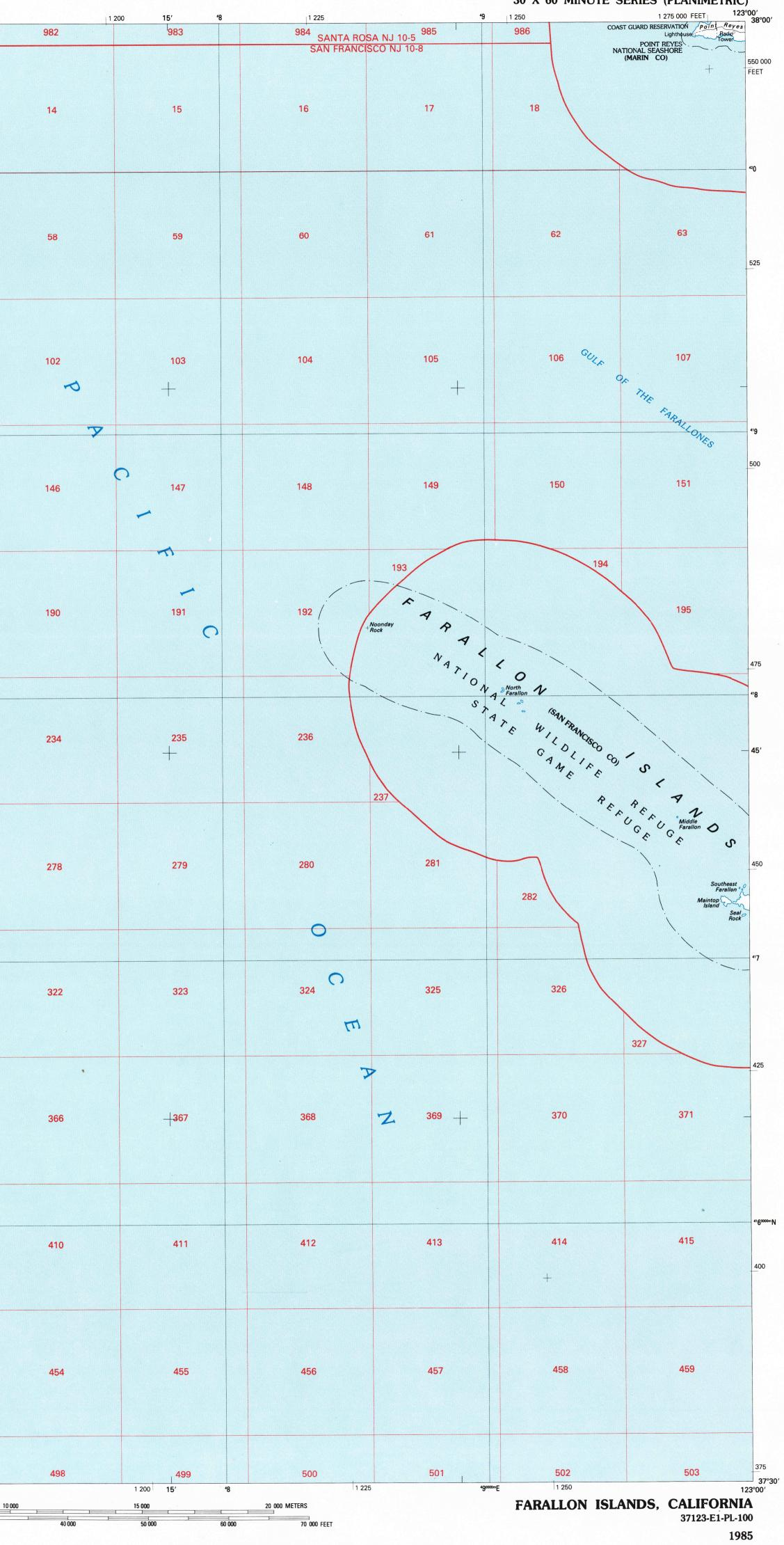


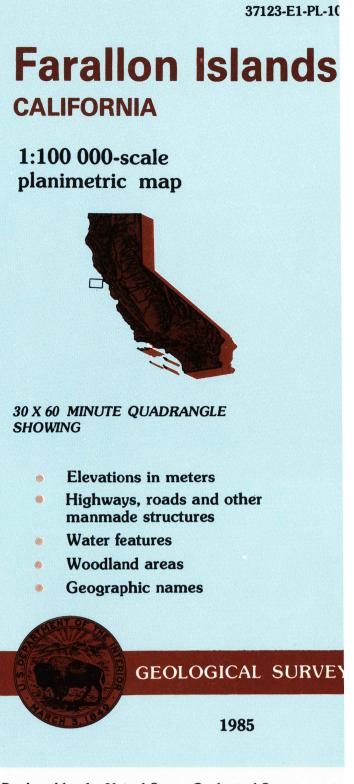
## FARALLON ISLANDS, CALIFORNIA

	1 100	45	1 125 <b>30</b> '	<b>46</b> ∣ 1 150		1 175 <b>47</b>	
	976	977	978	979	980	981	
	8	9	10	11	12	13	
	52	53	54	55	56	57	
	96 +	97	· 98 +	99	100	101	
,	140	141	142	143	144	145	
8	184	185	186	187	188	189	
,	228	229	230 +	231	232	233	
1	272	. 273	274	275	276	277	
5	316	317	318	319	320	321	
9	360	361	362 +	363	364	+ 365	
3	404	405	406	407	408	409	
7	448	449	. 450	451	452	453	
1		<b>493</b> 100 <b>45</b>	494 1 125 30'	495 *6	496	<b>497</b> 1 175	
10 11 	12 13 14 15 16 	17 18 19 20 17 18 19 20 11 12 13	SCALE 1:100 CENTIMETER ON THE MAP REPRESENTS 1 KI	LOMETER ON THE GROUND		5000 	10 000






Secondary highway, hard surface ..... Light duty road, principal street, hard or improved surface ..... Other road or street; trail ..... Route marker: Interstate; U. S.; State..... Railroad: standard gage; narrow gage..... Bridge; overpass; underpass..... Tunnel: road; railroad..... Built up area; locality; elevation..... Airport; landing field; landing strip..... National boundary..... State boundary..... County boundary..... National or State reservation boundary ..... Land grant boundary..... U. S. public lands survey: range, township; section ..... Range, township; section line: protracted ..... Power transmission line; pipeline..... Dam; dam with lock..... Cemetery; building ..... Windmill; water well; spring...... Campground; picnic area; U. S. location monument...... i 🛪 🔺 Ruins; cliff dwelling..... Distorted surface: strip mine, lava; sand..... Contours: index; intermediate; supplementary..... Bathymetric contours: index; intermediate..... Stream, lake: perennial; intermittent..... Rapids, large and small; falls, large and small..... Area to be submerged; marsh, swamp ..... Land subject to controlled inundation; woodland..... Scrub; mangrove..... Orchard; vineyard .....



- Produced by the United States Geological Survey Compiled from USGS 1:24 000-scale topographic map dated 1976 Planimetry revised from aerial photographs
- taken 1983 and other source data. Revised information
- not field checked. Map edited 1985 Farallon Islands compiled from NOS/NOAA Chart 18645 (1982) Projection and 10 000-meter grid, zone 10
- Universal Transverse Mercator
- 25 000-foot grid ticks based on California coordinate system, zone 3. 1927 North American Datum
- To place on the predicted North American Datum 1983 move the projection lines 16 meters north and 97 meters east
- Offshore protraction survey data, printed in red, furnished by the Minerals Management Service. Heavy lines indicate limits of
- MMS Outer Continental Shelf Official Protraction Diagrams dated November 2, 1976. The protractions on this map are not for Federal leasing purposes; for such purposes, refer to
- the 1:250 000-scale OCS Official Protraction Diagrams available from the Minerals Management Service There may be private inholdings within the boundaries of
- the National or State reservations shown on this map
- NATIONAL GEODETIC VERTICAL DATUM OF 1929
- THIS MAP COMPLIES WITH NATIONAL MAP ACCURACY STANDARDS




FOR SALE BY U.S. GEOLOGICAL SURVEY, DENVER, COLORADO 80225 OR RESTON, VIRGINIA 22092

## **RETURN TO:** NMD HISTORICAL MAP ARCHIVES USGS NATIONAL CENTER, MS-522 RESTON, VA 22092

## **Topographic Map Symbols**

Primary highway, hard surface ......



Safe Kat

A pamphlet describing topographic maps is available on request