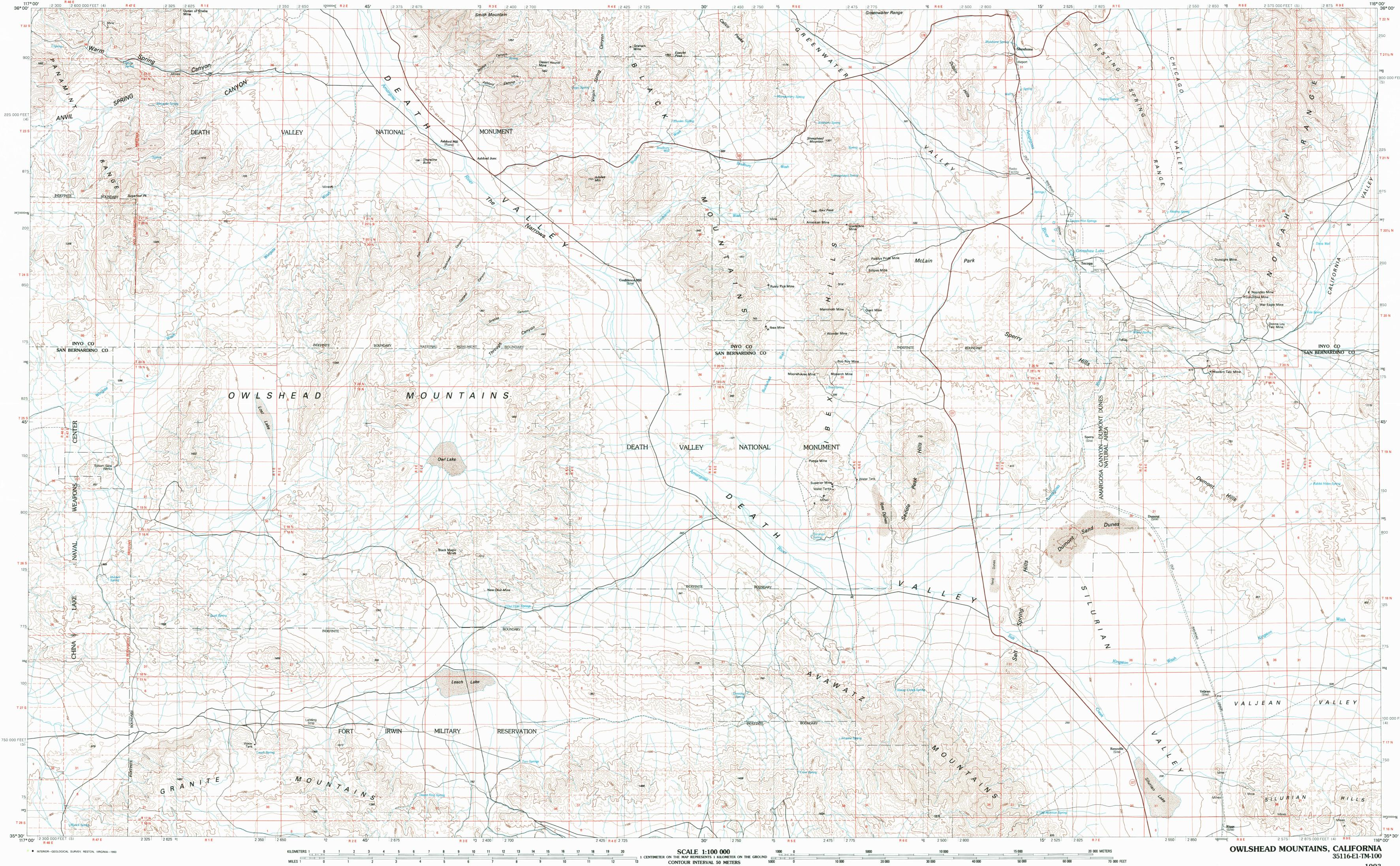
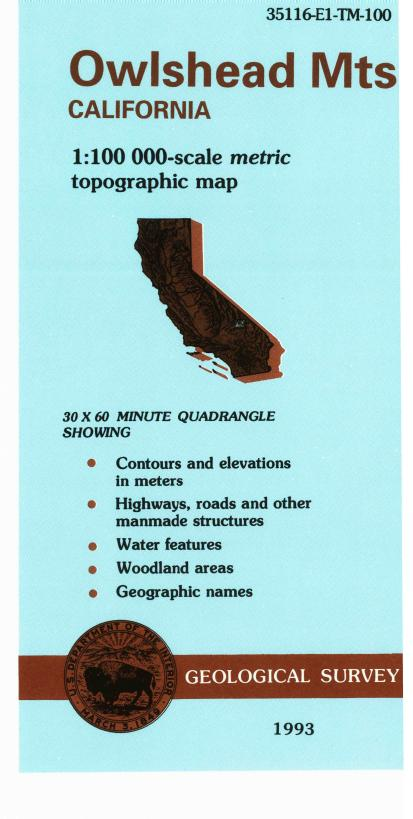
OWLSHEAD MOUNTAINS, CALIFORNIA



30 X 60 MINUTE SERIES (TOPOGRAPHIC)

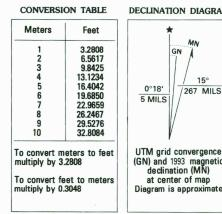


Produced by the United States Geological Survey Compiled from USGS 1:62 500-scale topographic maps dated 1948-1956. Planimetry revised from aerial photographs taken 1976-80 and other source data. Revised information not field checked. Map edited 1993 1927 North American Datum (NAD 27). Projection and 10 000-meter grid: Universal Transverse Mercator, zone 11 25 000-foot ticks: California coordinate system, 5 and 4 zones

The difference between NAD 27 and North American Datum of 1983 (NAD 83) is too small to show at this scale. The values of the shift between the datums for 7.5-minute intersections are given in USGS Bulletin 1875 There may be private inholdings within the boundaries of the National or State reservations shown on this map Protracted land lines are dashed

CONTOUR INTERVAL 50 METERS NATIONAL GEODETIC VERTICAL DATUM OF 1929 ELEVATIONS SHOWN TO THE NEAREST METER

THIS MAP COMPLIES WITH NATIONAL MAP ACCURACY STANDARDS



0°18' /267 MILS


	2	3
4		5
6	7	8
2 Deat 3 Las V 1 Ridg 5 Meso 5 Cudo	ecrest uite Lake leback La Mountai	e ke

FOR SALE BY U.S. GEOLOGICAL SURVEY, DENVER, COLORADO OR RESTON, VIRGINIA 22092 USGS NMD HIST MAP ARCHIVES MAR 3 1 1993

Topographic Map Symbols

REC'D FILE COPY

Primary highway, hard surface ... Secondary highway, hard surface. Light duty road, principal street, hard or improved surf Other road or street; trail Route marker: Interstate; U. S.; State. Railroad: standard gage; narrow gage Bridge; overpass; underpass..... Tunnel: road; railroad...... Built up area; locality; elevation..... Airport; landing field; landing strip... National boundary.... State boundary. County boundary .. National or State reservation bounda Land grant boundary U. S. public lands survey: range, Range, township; section line: protr Power transmission line; pipel Dam; dam with lock. Cemetery; building Windmill; water well; spring Mine shaft; adit or cave; mine, quarry; gravel Campground; picnic area; U. Ruins; cliff dwelling.. Distorted surface: strip mine, lava; sand apids, large and small; falls, large and sma Area to be submerged; ma Land subject to controlled inundation; crub; mangro rchard: vineval



A pamphlet describing topographic maps is available on request

1993