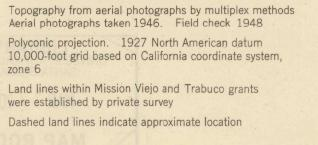



APPROXIMATE MEAN

DECLINATION, 1948

ROAD CLASSIFICATION

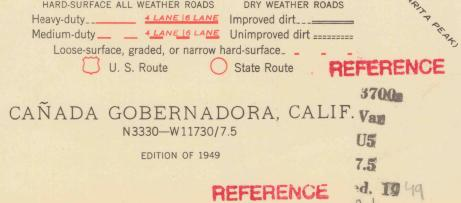




0

CONTOUR INTERVAL 20 FEET DATUM IS MEAN SEA LEVEL

THIS MAP COMPLIES WITH NATIONAL MAP ACCURACY STANDARDS FOR SALE BY U.S. GEOLOGICAL SURVEY, DENVER, COLORADO OR WASHINGTON 25, D.C.



C.1