UNITED STATES DEPARTMENT OF THE INTERIOR GEOLOGICAL SURVEY میں 117°37'30″ 33°22'30″'

COPY Rund Reliting.

FILE

STATE OF CALIFORNIA EARL WARREN, GOVERNOR C. H. PURCELL, DIRECTOR OF PUBLIC WORKS EDWARD HYATT, STATE ENGINEER LAGUNA BEACH 18 MI. SAN ONOFRE 0.8 MI. (SAN CLEMENTE)

R 7 W R/GW

0

A

S

7

N

7

7

C

A

1.

A

SAN ONOFRE BLUFF QUADRANGLE CALIFORNIA-SAN DIEGO CO. 7.5 MINUTE SERIES (TOPOGRAPHIC) 117°30′

(SP

33°22′30″

440,000

9 S.

. 10 S.

Jankan .

DD

CAMP PENDLETON

\$ \$

A

RESERVATION

S

A

C

A

1

C

35'


0

32′30″

1610000 FEET |

821

NAVAL

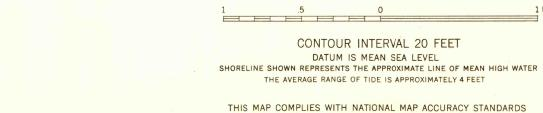


Topography from aerial photographs by multiplex methods Aerial photographs taken 1946. Field check, 1948

1000 7000 FEET 3000 5000 6000 1000 2000 4000

HARD-SURFACE ALL WEATHER ROADS DRY WEATHER ROADS Heavy-duty__ _____ 4 LANE 16 LANE Improved dirt_____

Polyconic projection. 1927 North American datum 10,000-foot grid based on California coordinate system, zone 6

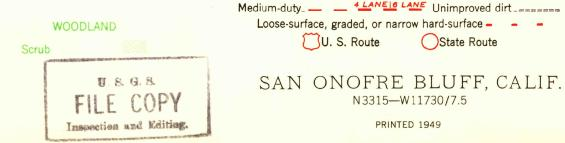


15² HLYON

NETIC

NORTH

APPROXIMATE MEAN DECLINATION, 1948



JUN 281949 4295

FOR SALE BY U. S. GEOLOGICAL SURVEY, WASHINGTON 25, D. C.

1 KILOMETER
