


Prepared under the direction of the Chief of Engineers by the Army Map Service (AM), Corps of Engineers, Department of the Army, Washington, D. C. Compiled in 1947 by stereophotogrammetric (multiplex) methods. Aerial photography 1945. Horizontal control by USGS, USC&GS and Corps of Engineers. Vertical control by USGS and USC&GS. Public Land Survey lines are based on the Mt. Diablo Principal Meridian. This map complies with the national standard map accuracy requirements. Map field checked.

MONTEREY COUNTY

N3630-W12137.5/7.5


CONTOUR INTERVAL 20 FEET WITH AUXILIARY CONTOURS




AT 10 FOOT INTERVALS DATUM IS MEAN SEA LEVEL TRANSVERSE MERCATOR PROJECTION

1927 NORTH AMERICAN DATUM

REPRINTED FROM MILITARY EDITION FOR CIVIL USE PENDING REVISION FOR STANDARD ISSUE SOLD AND DISTRIBUTED BY U. S. GEOLOGICAL SURVEY, WASHINGTON 25, D. C.





170

NORTH

IRUE N

MA

APPROXIMATE MEAN

DECLINATION, 1947

NORTH