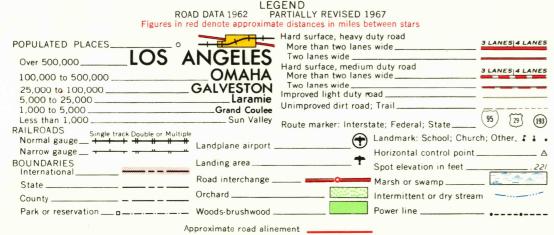
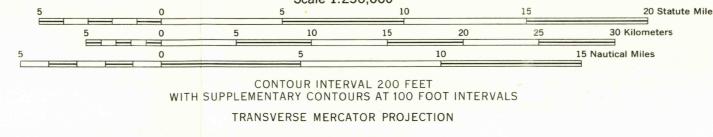


Prepared by the Army Map Service (KC), Corps of Engineers, U.S. Army, Washington, D.C. Compiled in 1961 by photogrammetric methods and from United States quadrangles, 1:24,000, 1:25,000, 1:50,000, and 1:62,500, 1919-56. Planimetric detail revised by photo-planimetric methods. Horizontal and vertical control by USGS, USC&GS, USCE, USFS, and USBR. Map field checked 1962. Limited revision by U.S.

100,000-foot grid based on California coordinate system, zone 4 10,000-meter Universal Transverse Mercator grid ticks, zone 11, shown






1965 MAGNETIC DECLINATION FROM TRUE NORTH FOR THIS SHEET VARIES FROM 16½° (290 MILS) EASTERLY FOR THE CENTER OF THE WEST EDGE TO 16° (280 MILS) EASTERLY FOR THE CENTER OF THE EAST EDGE.

FOR SALE BY U.S. GEOLOGICAL SURVEY, DENVER, COLORADO 80225, OR WASHINGTON, D.C. 20242

NI 11-5 SAN BERNARDII



TOWNSHIP OR RANGE LINE -LAND GRANT BOUNDARY \_\_\_\_..\_

18 17 16 15 14 13 19 20 21 22 23 24 30 | 29 | 28 | 27 | 26 | 25 31 32 33 34 35 36

FRESNO, CALIFORNIA 1962 LIMITED REVISION 1967