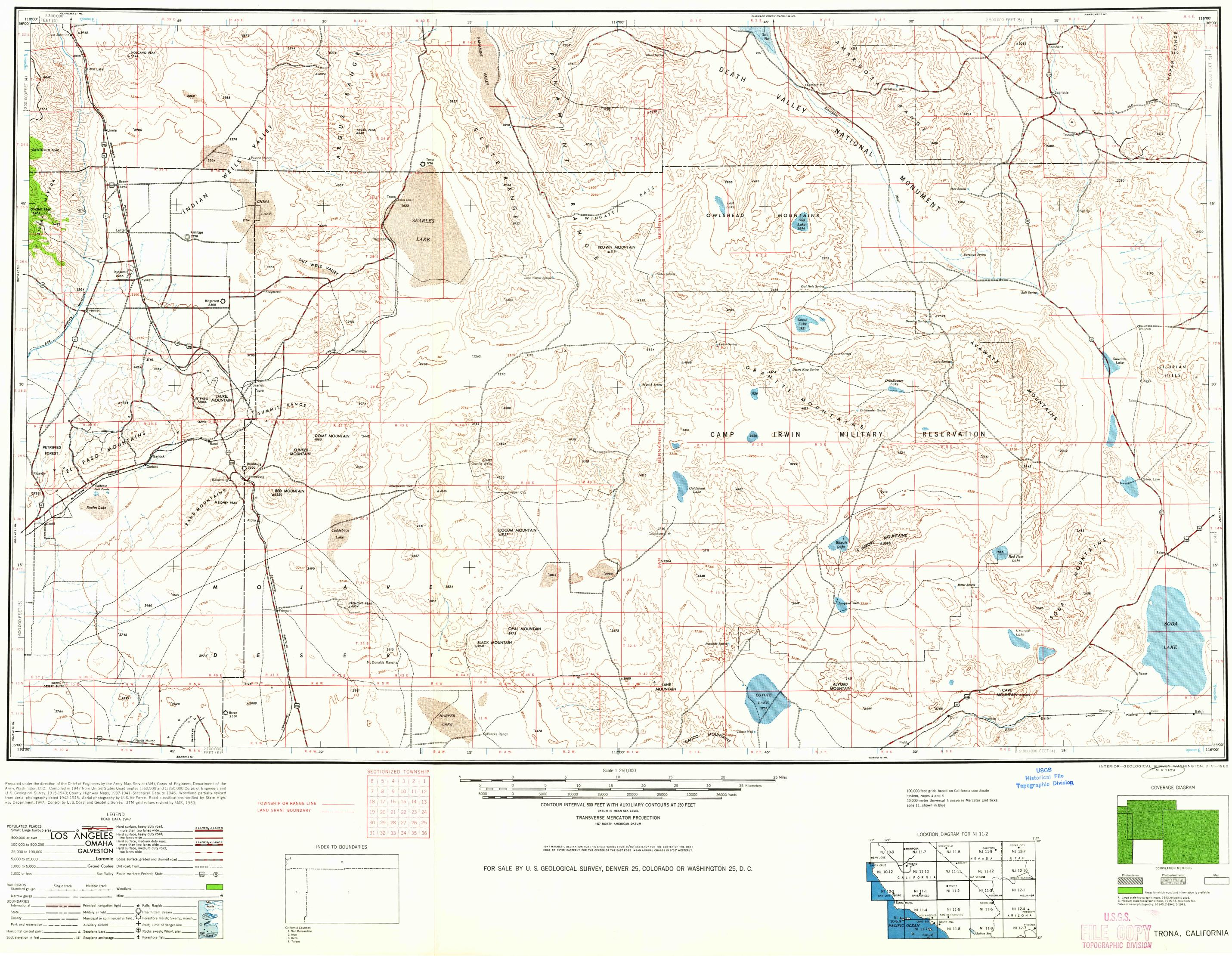
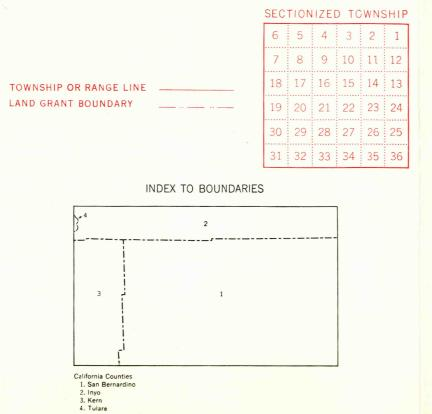
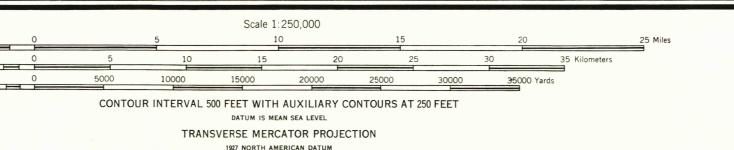
WESTERN UNITED STATES 1:250,000



			GEND NATA 1947	
POPULATED PLACES Small; Large built-up are 500,000 or over 100,000 to 500,000 25,000 to 100,000	LOS A		Hard surface, heavy duty road, more than two lanes wide	3 LANES 4 LANES
5,000 to 25,000		Laramie	Loose surface, graded and drained road	
1,000 to 5,000		Grand Coulee	Dirt road; Trail	_ =====
1,000 or less		Sun Valley	Route markers: Federal; State	- =155==75=
RAILROADS Standard gauge	Single track	Multiple track	Woodland	
Narrow gauge			Mine	
BOUNDARIES International		 Principal navigation 	light 🖈 Falls; Rapids	Falls Rapids
State	· · ·	Military airfield	O Intermittent stream	_
County		Municipal or comme	rcial airfield_ 📿 Foreshore marsh; Swamp, mars	h
Park and reservation		Auxiliary airfield	+ Reef; Limit of danger line	
Horizontal control point		Seaplane base	① Rocks awash; Wharf, pier	Mud antime
Spot elevation in feet				all the second states



TRONA



NI. 11-2

2130