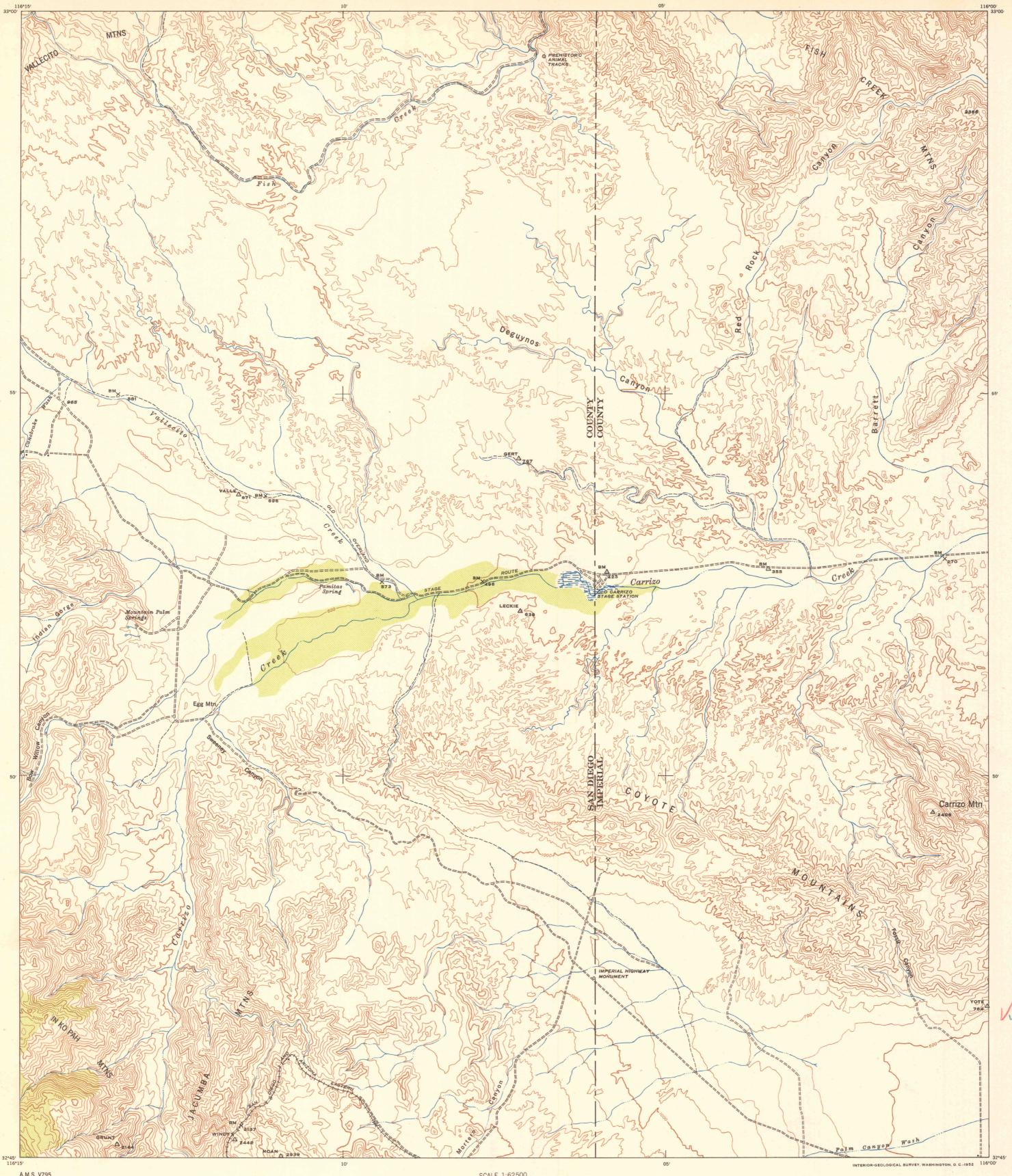
CALIFORNIA

CARRIZO MOUNTAIN



32°45′ 116°15′

A.M.S. V795 First Edition (AMS 1); 1942; (AMS 3), 1947.

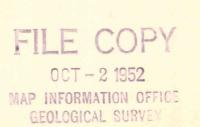
Prepared under the direction of the Chief of Engineers by the Army Map Service (AM), U. S. Army, Washington, D. C. Scale changed, marginal data revised and Universal Transverse Mercator Grid added, 1947. Copied in 1947 from California, 1:62,500, AMS, Carrizo Mtn., 1944. Original map compiled by stereophotogrammetric methods for the Army Map Service by the 29th Engineer Battalion, U. S. Army. Horizontal control by USC&Gs and the 29th Engineer Battalion, U. S. Army. Vertical control by the 29th Engineer Battalion, U. S. Army. Aerial photography by U. S. Army Air Force, 1939.

LEGEND ROAD DATA 1943 3 LANE | 4 LANE Loose surface, graded, dry-weather road ____ =

Hard surface, heavy duty road more than two lanes wide Hard surface, heavy duty roa two lanes wide; Federal rou Secondary, hard surface, all-v two lanes wide; State route	3 L, te marker	-101-	Trail; Dirt road Railroad in stree	graded, dry-weath et; Carline in stree	et	====
RAILROADS Standard gauge	Single track	Double track	Single track	Double track	Single track	
Narrow gauge				- Hoge Hoge Home		
Single track carline BOUNDARIES International			Double track ca	Intermittent I	httiinii	
State		Horizontal	control sta_ 🛆	Intermittent s	tream	~1
County (with monument) _		Bench mark	×X	Dam		- 45
County subdivision		Spot elevat	ion 168		-	
Reservation		S-846-44		Large rapids :	and falls	- 19
Military reservation	MIL RES			Swamp, mars	h	3
School; Church				Rocks awash	2	**
Cemetery	_ [<u>†</u>]			Wharf, pier_		
Churchward				Man made ch	araliaa	


SCALE 1:62500 3 Miles 4000 Meters 2000 3000 1000 3000 4000 Yards 2000 1000

> CONTOUR INTERVAL 100 FEET DATUM IS MEAN SEA LEVEL (1929 AD.) TRANSVERSE MERCATOR PROJECTION



10'





A. San Diego County B. Imperial County

Sheet 2749 IV falls within NI 11-11, AMS V502, 1:250,000

REPRINTED FROM MILITARY EDITION FOR CIVIL USE 1952 FOR SALE BY U. S. GEOLOGICAL SURVEY, FEDERAL CENTER, DENVER, COLORADO OR WASHINGTON 25, D. C.

CARRIZO MOUNTAIN, CALIFORNIA N3245-W11600/15