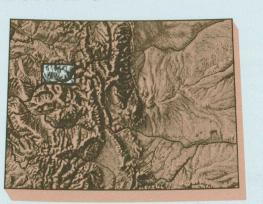



1:100 000-scale metric topographic map of


## Glenwood Springs COLORADO



30 X 60 MINUTE QUADRANGLE SHOWING

- Contours and elevations
- in meters
- Highways, roads and other
- manmade structures
- Water features
- Woodland areas





Produced by the United States Geological Survey
Compiled from USGS 1:24 000-scale topographic maps dated
1952–1977. Planimetry revised from aerial photographs taken
1977 and other source data. Revised information not

field checked. Map edited 1981

Projection and 10 000-meter grid, zone 13: Universal
Transverse Mercator
25 000-foot grid ticks based on Colorado coordinate system, central and north zones
1927 North American Datum

To place on the predicted North American Datum 1983 move the projection lines 6 meters north and 54 meters east

There may be private inholdings within the boundaries of the National or State reservations shown on this map

CONTOUR INTERVAL 50 METERS
NATIONAL GEODETIC VERTICAL DATUM OF 1929
ELEVATIONS SHOWN TO THE NEAREST METER

THIS MAP COMPLIES WITH NATIONAL MAP ACCURACY STANDARDS

FOR SALE BY U.S. GEOLOGICAL SURVEY, P.O. BOX 25286, DENVER, COLORADO, 80225



## Topographic Map Symbols

Secondary highway, hard surface ..... Light duty road, principal street, hard or improved surface .... Other road or street; trail ....... Route marker: Interstate; U. S.; State..... Railroad: standard gage; narrow gage..... Bridge; overpass; underpass..... Tunnel: road; railroad..... .... 155 Built up area; locality; elevation..... .. — Airport; landing field; landing strip.... National boundary..... State boundary..... County boundary..... National or State reservation boundary..... Land grant boundary..... U. S. public lands survey: range, township; section ..... Range, township; section line: protracted ..... Windmill; water well; spring..... Ruins; cliff dwelling..... Distorted surface: strip mine, lava; sand.....

A pamphlet describing topographic maps is available on request

Land subject to controlled inundation; woodland.....

Rapids, large and small; falls, large and small.....

Area to be submerged; marsh, swamp .....

Scrub; mangrove...... Orchard; vineyard......

> G 3700 s100 .G4

MAP ROOM