



1:100 000-scale metric topographic map of VAIL COLORADO



30 X 60 MINUTE QUADRANGLE SHOWING

- Contours and elevations
- in meters
- Highways, roads and other manmade structures
- Water features
- Woodland areas





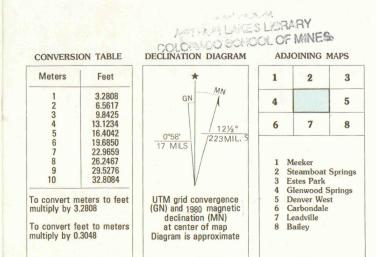
Produced by the United States Geological Survey
Compiled from USGS 1:50 000-scale topographic maps dated
1975–1978. Map edited 1980
Projection and 10 000-meter grid, zone 13: Universal

Transverse Mercator
25 000-foot grid ticks based on Colorado coordinate
system, north and central zones
1927 North American Datum
To place on the predicted North American Datum 1983 move
the projection lines 5 meters north and 52 meters east
There may be private inholdings within the boundaries of
the National or State reservations shown on this map

CONTOUR INTERVAL 50 METERS
NATIONAL GEODETIC VERTICAL DATUM OF 1929
ELEVATIONS SHOWN TO THE NEAREST METER



THIS MAP COMPLIES WITH NATIONAL MAP ACCURACY STANDARDS



FOR SALE BY U. S. GEOLOGICAL SURVEY, DENVER, COLORADO 80225, OR RESTON, VIRGINIA 22092

## Topographic Map Symbols

rimary highway, hard surface	
econdary highway, hard surface	
ght duty road, principal street, hard or improved surface	
ther road or street; trail	
oute marker: Interstate; U. S.; State	
ailroad: standard gage; narrow gage	
ridge; overpass; underpass	
unnel: road; railroad	
uilt up area; locality; elevation	• 155
rport; landing field; landing strip	
ational boundary	
tate boundary	
ounty boundary	
ational or State reservation boundary	
and grant boundary	seem to the management of the parameters and the seems
S. public lands survey: range, township; section	AMMANUSCHICKS
ange, township; section line: protracted	
ower transmission line; pipeline	
am; dam with lock	
emetery; building	
/indmill; water well; spring	ň 0 0~
ine shaft; adit or cave; mine, quarry; gravel pit	
ampground; picnic area; U. S. location monument	* *
uins; cliff dwelling	
istorted surface: strip mine, lava; sand	
ontours: index; intermediate; supplementary	
athymetric contours: index; intermediate	
tream, lake: perennial; intermittent	
apids, large and small; falls, large and small	D+
rea to be submerged; marsh, swamp	Alle was alle

namphlet describing topographic maps is available on request

