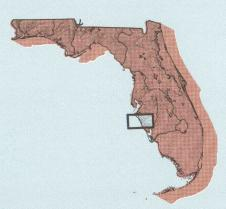


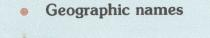
1:100 000-scale metric topographic map of


## Sarasota FLORIDA



30 X 60 MINUTE QUADRANGLE SHOWING

- Contours and elevations
- in meters
- Highways, roads and other manmade structures
- Water features
- Woodland areas



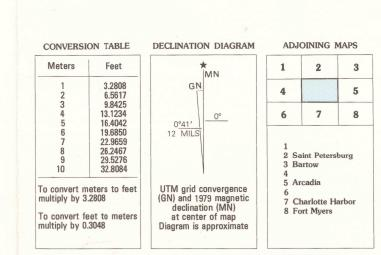


Produced by the United States Geological Survey Compiled from USGS 1:24 000-scale topographic maps dated 1973. Planimetry revised from aerial photographs taken 1977 and other source data. Revised information not field checked. Map edited 1979 Projection and 10 000-meter grid, zone 17: Universal Transverse Mercator 25 000-foot grid ticks based on Florida coordinate system, west zone 1927 North American Datum To place on the predicted North American Datum 1983 move the projection lines 32 meters south and 16 meters west

CONTOUR INTERVAL 5 METERS NATIONAL GEODETIC VERTICAL DATUM OF 1929 ELEVATIONS SHOWN TO THE NEAREST METER

There may be private inholdings within the boundaries of the National or State reservations shown on this map

THIS MAP COMPLIES WITH NATIONAL MAP ACCURACY STANDARDS



FOR S. ISBN # 0607143002 FL 100

Light duty road, principal street, hard or improved surface.... Route marker: Interstate; U. S.; State...... Railroad: standard gage; narrow gage....... Mine shaft; adit or cave; mine, quarry; gravel pit ..... Rapids, large and small; falls, large and small..... Area to be submerged; marsh, swamp .....

A pamphlet describing topographic maps is available on request

Land subject to controlled inundation; woodland.....