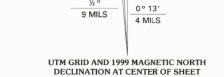


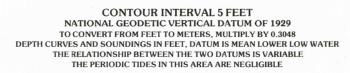
itional purposes

North American Datum of 1983 (NAD 83). Projection and 1 000-meter grid: Universal Transverse Mercator, zone 16 2 500-meter ticks: Flordia Coordinate System of 1983 (north zone) 10 000-foot ticks: Alabama Coordinate System of 1983 (west zone) North American Datum of 1927 (NAD 27) is shown by dashed corner ticks. The values of the shift between NAD 83 and NAD 27 for 7.5-minute intersections are obtainable from National Geodetic Survey NADCON software


There may be private inholdings within the boundaries of the National or State reservations shown on this map Landmark buildings verified 1970



20% TOTAL RECOVERED FIBER



FEET





QUADRANGLE LOCATION

X-E0909709036