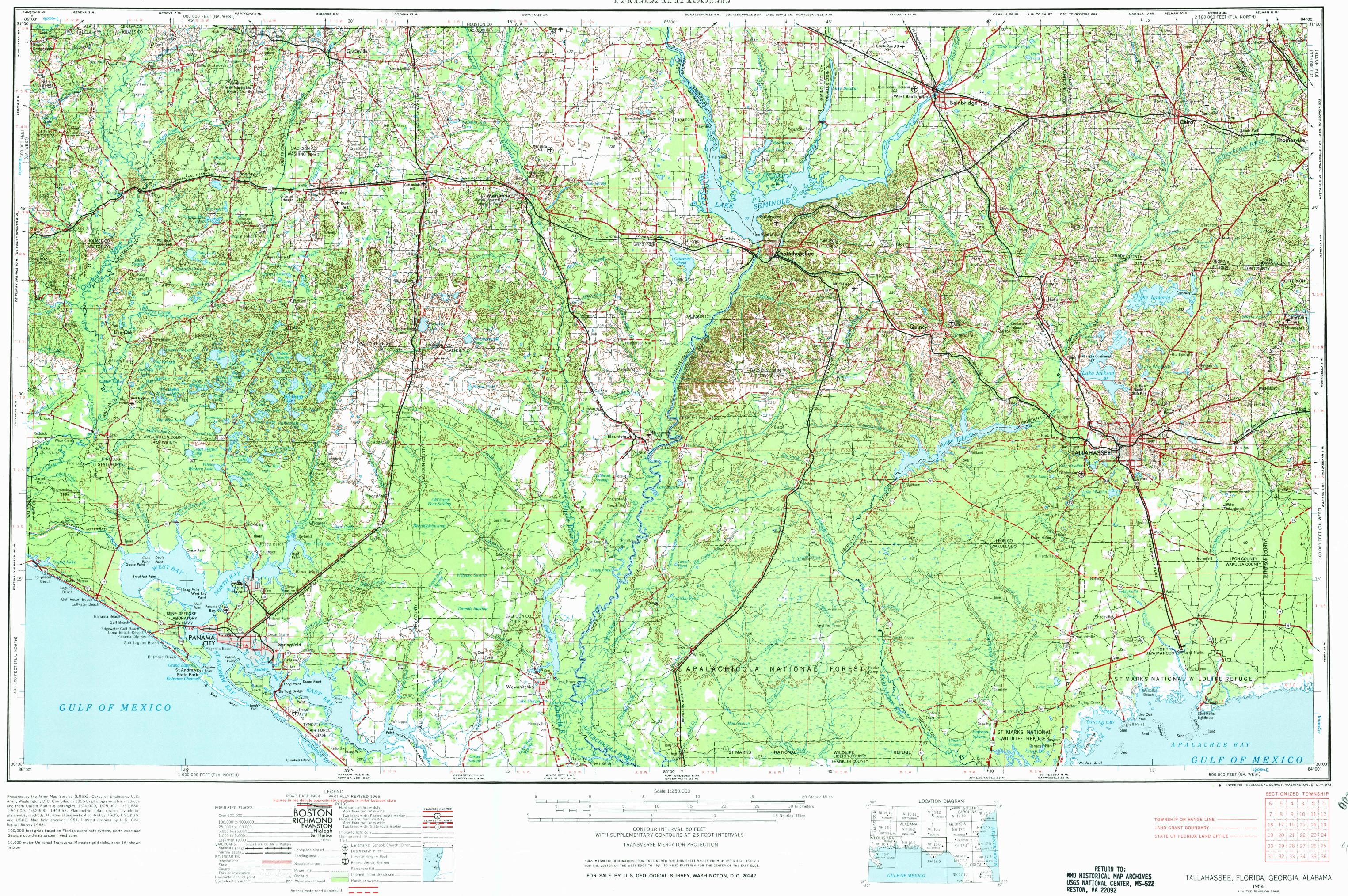


EASTERN UNITED STATES 1:250,000



logical Survey 1966.





Approximate road alinement

90°	L	OCATION D	IAGRÀM	80°
SS NI 16-10 SS MERIDIAN SS PP NH 16-1	NI 16-11 Montgomery	NI 16-12 PHENIX CITY	MACON SOU CAROLI NI 17-10	TH 33
HATTIESBURG	ALABAMA NH 16-2 ANDALUSIA	NH 16-3 • dothan	GEORGIA NH 17-1 waycross®	NH 17-2 BRUNSWICK
NH 16-4	NH 16-5	NH 16-6 TALLAHASSEE	NH 17-4	NH 17-5
NH 16-7 BRETON SOUND		APALACHICOLA .NH 16-9	GAINESVILLE NH 17-7 FLC	NH 17-8 DAYTONA BEACH A RIDA
GULF OF MEXICO			NH 17-10	0R: ANDO) NH 17-11 80

NH 16-6

1954 LIMITED REVISION 1966