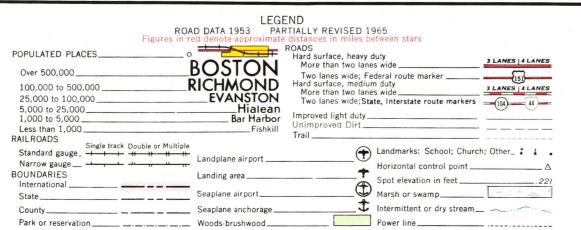
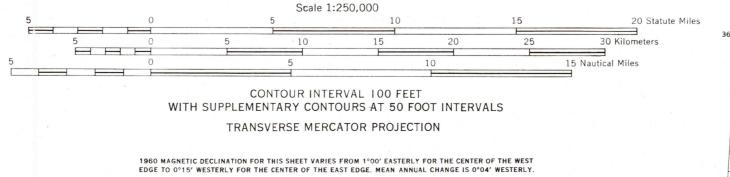


Prepared by the Army Map Service, (KCSX), Corps of Engineers, U.S. Army, Washington, D.C. Compiled in 1956 by photogrammetric methods and from USGS and AMS quadrangles, 1:62,500 and 1:50,000, 1909-48. Planimetric detail revised by photo-planimetric methods. Horizontal and vertical control by USGS, USC&GS, USCE and South Carolina Geodetic Survey and Georgia Geodetic Survey. Photography field annotated 1953. Limited revision by U.S. Geological Survey 1965.

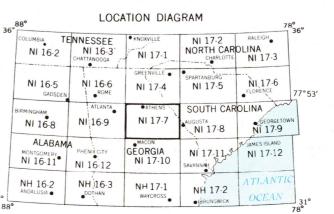
100,000-foot grids based on Georgia coordinate system, east and west zones and South Carolina coordinate system, north zone 10,000-meter Universal Transverse Mercator grid ticks, zone 17, shown in blue



Approximate road alinement



FOR SALE BY U. S. GEOLOGICAL SURVEY, RESTON, VIRGINIA 22092



USCS
Historical File
Topographic Division

5235