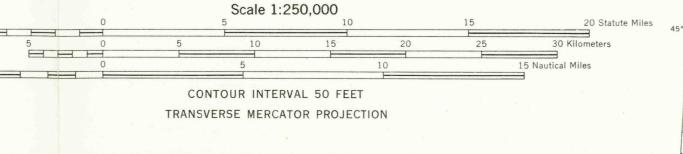


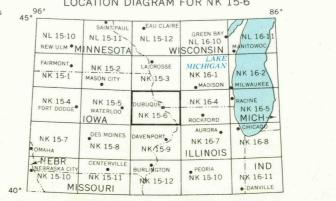
100,000-foot grids based on lowa coordinate system, north zone, Wisconsin coordinate system, south zone and Illinois coordinate system, west zone 10,000-meter Universal Transverse Mercator grid ticks, zone 15, shown in blue



Park or reservation _____ Woods-brushwood _

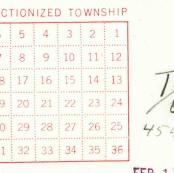


FOR SALE BY U. S. GEOLOGICAL SURVEY, DENVER 25, COLORADO OR WASHINGTON 25, D. C.









FEB 1 7 1970