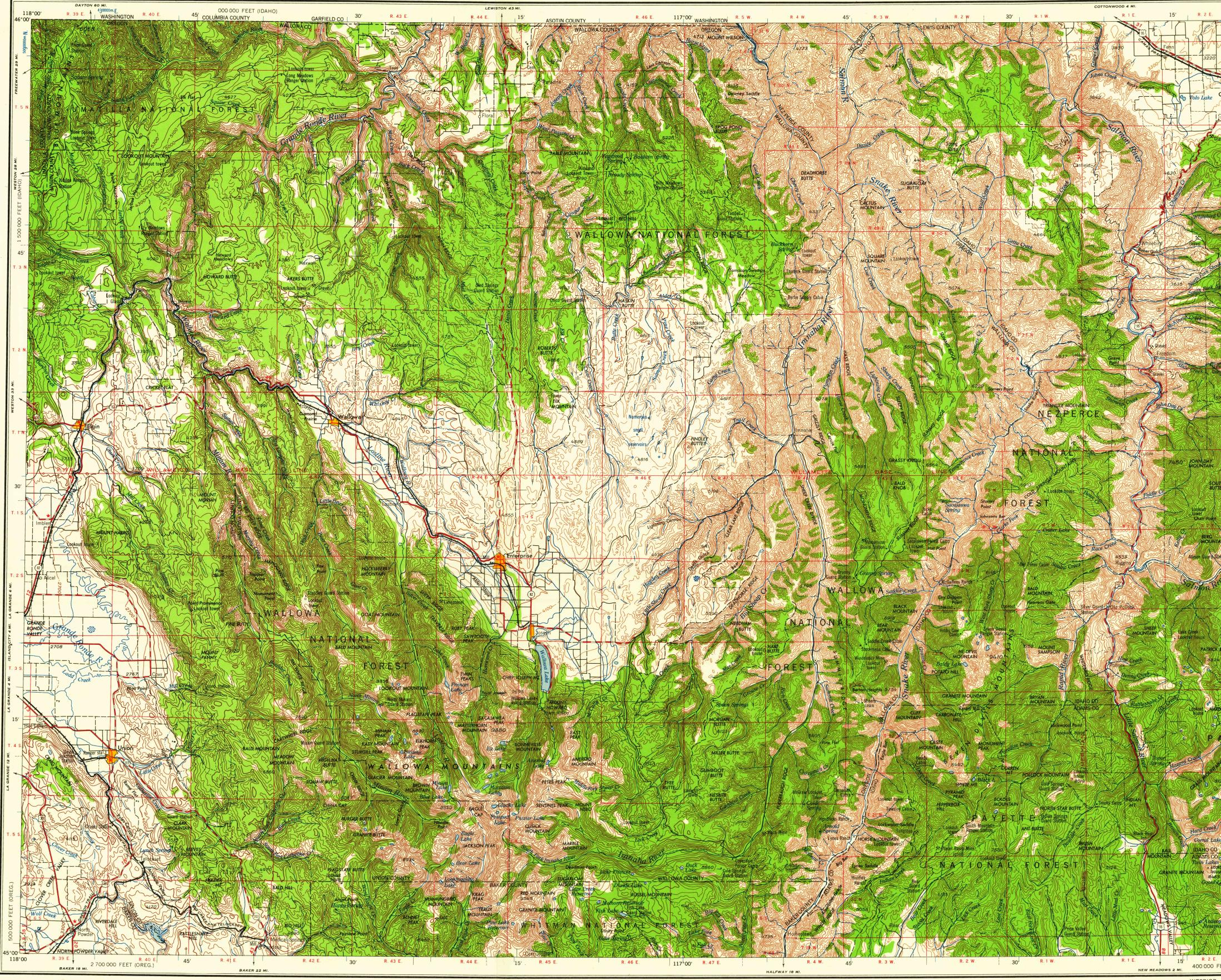
WESTERN UNITED STATES 1:250,000



Prepared by the Army Map Service (ESCSX), Corps of Engineers, U. S. Army, Washington, D. C. Compiled in 1956 by photogrammetric methods and from: Idaho, 1:125,000 U.S. Geological Survey, Riggins, 1944. Planimetric detail revised by photo-planimetric methods. Horizontal and vertical control by USC&GS, USGS, USFS and CE. Photography field annotated 1955. 100,000-foot grids based on Oregon coordinate system, parth area and Idaba coordinate system. north zone and Idaho coordinate system, west zone 10,000-meter Universal Transverse Mercator grid ticks, zone 11, shown in blue

POPULATED PLACES____ LOS ANGELES OMAHA GALVESTON Over 500,000 100,000 to 500,000 ____

____Laramie ___Grand Coulee Sun Valley Narrow gauge ____ BOUNDARIES International ____ State____ -----County____

anding area lane airpor Seaplane anchorage Park or reservation _____ Woods-brushwood ____


LEGEND ROAD DATA 1955 Figures in red denote approximate distances in miles between stars ROADS Hard surface, heavy duty More than two lanes wide More than two lanes wide _____ Two lanes wide; Federal route marker _____ Hard surface, medium duty ______ More than two lanes wide_ Two lanes wide; State route marke Improved light duty____ improved dirt __

_____ Landmarks: School; Church; Other_ : : Horizontal control point Spot elevation in feet ______221 _ Marsh or swamp_____ TIntermittent or dry stream Power line

3 LANES | 4 LANES

3 LANES | 4 LANES

______10

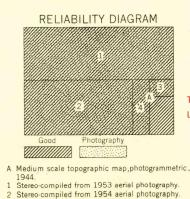


GRANGEVILLE

Scale 1:250.000 20 Statute Miles 30 Kilometers 15 Nautical Miles CONTOUR INTERVAL 200 FEET WITH SUPPLEMENTARY CONTOURS AT 100 FOOT INTERVALS TRANSVERSE MERCATOR PROJECTION

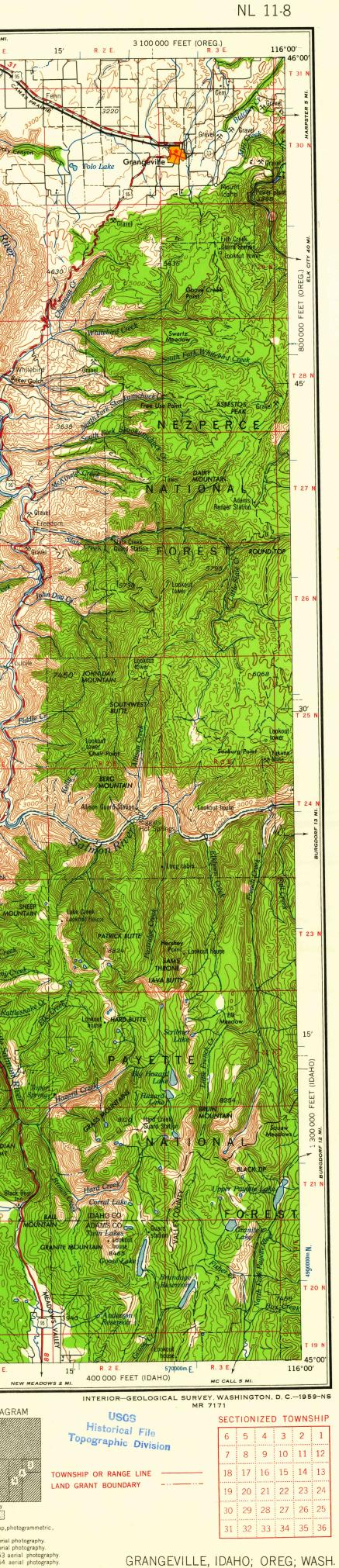
1955 MAGNETIC DECLINATION FOR THIS SHEET VARIES FROM 20°00' EASTERLY FOR THE CENTER OF THE WEST EDGE TO 19°45' EASTERLY FOR THE CENTER OF THE EAST EDGE. MEAN ANNUAL CHANGE IS 0°03' WESTERLY. FOR SALE BY U. S. GEOLOGICAL SURVEY, DENVER 2, COLORADO OR WASHINGTON 25, D. C.

12	LOCATION DIAGRAM FOR NL 11-8					
40	NL 10-3	NL 11-1	• SPOKANE NL 11-2	NL 11-3	CHOTEAU • NL 12-1	
	NL 10-6	WASHINGTO	N NL 11-5	NL 11-6 HAMILTON	ONTANA NL 12-4 BUTTE	
	• DALLES NL 10-9	NL 11-7	GRANGEVILLE NL 11-8	NL 11-9	NL 12-7	
	NL 10-12	OREGON NL 11-10 CANYON CITY	BAKER	CHALLIS NL 11-12	NL 12-10 DUBOIS	
3.	NK 10-3 CRESCENT	NK 11-1	NK 11-2	NK 11-3 HAILEY	NK 12-1 IDAHO FALLS	



1944. 1 Stereo-compiled from 1953 aerial photography. 2 Stereo-compiled from 1954 aerial photography. 3 Planimetry revised from 1953 aerial photography. 4 Planimetry revised from 1954 aerial photography.





U.S.G.S.
FILLE GOPY