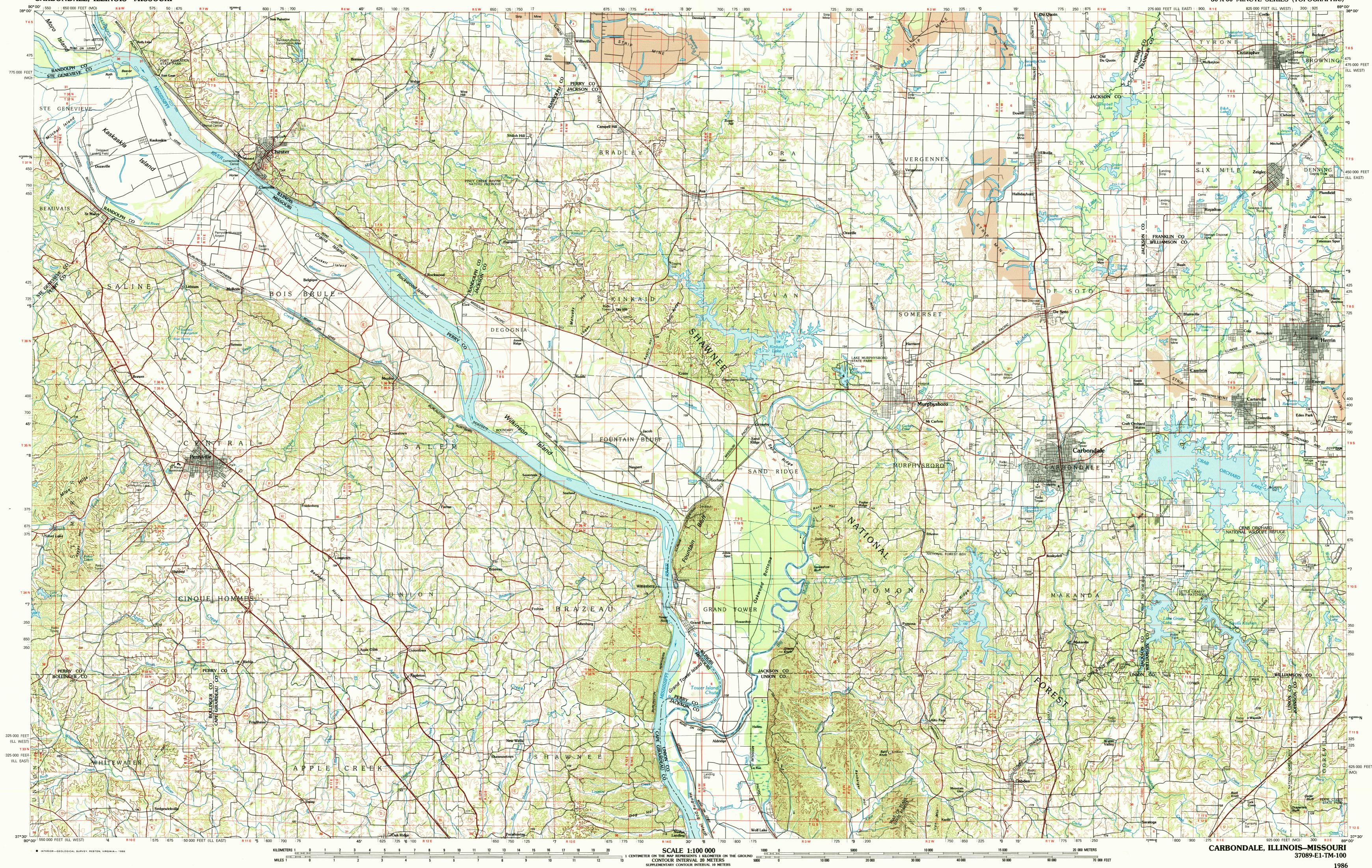
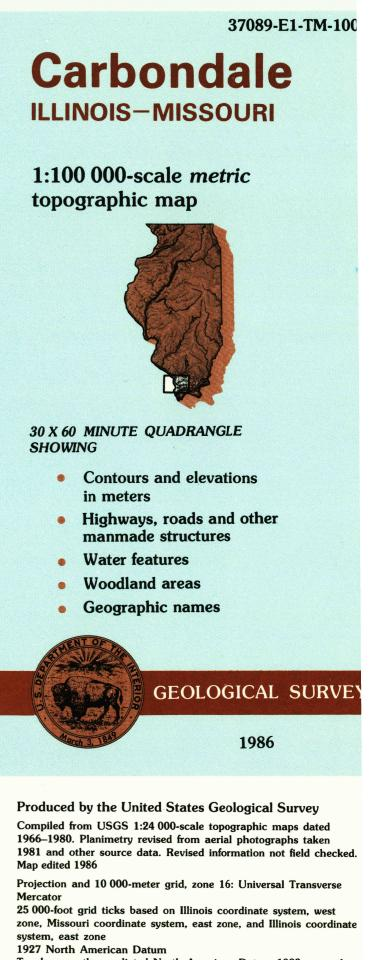
CARBONDALE, ILLINOIS-MISSOURI



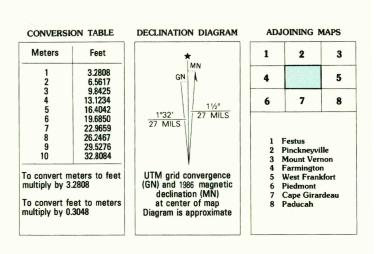
30 X 60 MINUTE SERIES (TOPOGRAPHIC)



To place on the predicted North American Datum 1983 move the projection lines 3 meters south and 7 meters east There may be private inholdings within the boundaries of the National or State reservations shown on this map

CONTOUR INTERVAL 20 METERS SUPPLEMENTARY CONTOUR INTERVAL 10 METERS NATIONAL GEODETIC VERTICAL DATUM OF 1929 ELEVATIONS SHOWN TO THE NEAREST METER

THIS MAP COMPLIES WITH NATIONAL MAP ACCURACY STANDARDS



FOR SALE BY U. S. GEOLOGICAL SURVEY, DENVER, COLORADO 80225 OR RESTON, VIRGINIA 22092

Topographic Map Symbols Primary highway, hard surface. Secondary highway, hard surface Light duty road, principal street, hard or improved surface Other road or street; trail Route marker: Interstate; U. S.; State ... Railroad: standard gage; narrow gage.. Bridge; overpass; underpass.... Tunnel: road; railroad • 155 Built up area; locality; elevation ... Airport; landing field; landing strip... National boundary _____ State boundary _____ County boundary National or State reservation boundar Land grant boundary. U. S. public lands survey: range, township; section Range, township; section line: protracte Dam; dam with lock 1 Cemetery; building. Windmill; water well; spring Mine shaft; adit or cave; mine, quarry; gravel pit \succ \times \checkmark Camparound: picnic area: U. S. location monument Ruins: cliff dwelling listorted surface: strip mine, lava; sand.. tours: index: intermediate: supplementar metric contours: index: intermediate \frown am, lake: perennial; intermittent.... ds, large and small; falls, large and small......

Area to be submerged; marsh, swamp Land subject to controlled inundation; woodland Scrub; mangrove.... Orchard; vineyard

A pamphlet describing topographic maps is available on request