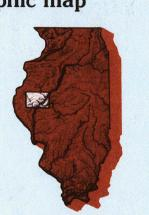


Macomb


1:100 000-scale metric topographic map



40090-A1-TM-100

30 X 60 MINUTE QUADRANGLE SHOWING

- Contours and elevations in meters
- Highways, roads and other
- manmade structures
- Water features
- Woodland areas
- Geographic names




Produced by the United States Geological Survey
Compiled from USGS 1:24 000-scale topographic maps
dated 1947-1981. Planimetry revised from aerial photographs
taken 1983-1986 and other source data. Revised information not
field checked. Map edited 1989

Projection and 10 000-meter grid, zone 15
Universal Transverse Mercator
25 000-foot grid ticks based on Illinois coordinate
system, west zone
1927 North American Datum
To place on the predicted North American Datum 1983, move
the projection lines 10 meters east
There may be private inholdings within the boundaries of
the National or State reservations shown on this map

CONTOUR INTERVAL 10 METERS
SUPPLEMENTARY CONTOUR INTERVAL 5 METERS
NATIONAL GEODETIC VERTICAL DATUM OF 1929
ELEVATIONS SHOWN TO THE NEAREST METER

THIS MAP COMPLIES WITH NATIONAL MAP ACCURACY STANDARDS



FOR SALE BY U. S. GEOLOGICAL SURVEY
DENVER, COLORADO 80225, OR RESTON, VIRGINIA 22099
GS NMD HISTORICAL MAP

JUN 2 1 1989

DFILE COPY
Topographic Map Symbols

A pamphlet describing topographic maps is available on request