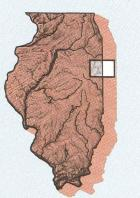



## Watseka ILLINOIS-INDIANA

1:100 000-scale planimetric map



30 X 60 MINUTE QUADRANGLE SHOWING

- Elevations in meters
- Highways, roads and other
- manmade structures
- Water features
- Woodland areas
- Geographic names



Produced by the United States Geological Survey

Compiled from USGS 1:24 000 and 1:62 500-scale topographic maps dated 1944-1980. Planimetry revised from aerial photographs taken 1981-83 and other source data. Revised information not field checked. Map edited 1984 Projection and 10 000-meter grid, zone 16, Universal Transverse Mercator 25 000-foot grid ticks based on Indiana coordinate system, west zone and Illinois coordinate system, east zone 1927 North American Datum To place on the predicted North American Datum 1983, move


There may be private inholdings within the boundaries of the National or State reservations shown on this map

NATIONAL GEODETIC VERTICAL DATUM OF 1929 ELEVATIONS SHOWN TO THE NEAREST METER

THIS MAP COMPLIES WITH NATIONAL MAP ACCURACY STANDARDS

Meters	Feet	*	1	2	3
1 2	3.2808 6.5617	GN MN	4		5
3 4 5 6	9.8425 13.1234 16.4042	0°	6	7	8
6 7	19.6850 22.9659	6 MILS			
8	26.2467 29.5276		100	awa	
10	32.8084		2 Kar 3 Knd	nkakee	
To convert meters to feet multiply by 3.2808		UTM grid convergence (GN) and 1984 magnetic declination (MN)	4 Fairbury 5 Logansport 6 Champaign		
To convert feet to meters multiply by 0.3048		at center of map Diagram is approximate	7 Danville 8 Lafavette		

FOR SALE BY U.S. GEOLOGICAL SURVEY **RESTON, VIRGINIA 22092** 



## Topographic Map Symbols

Light duty road, principal street, hard or improved surface .... Other road or street; trail..... Route marker: Interstate; U.S.; State ..... Railroad: standard gage; narrow gage...... <u>→</u> ← + + - ← . = -Airport; landing field; landing strip..... National boundary..... State boundary..... County boundary..... National or State reservation boundary...... Land grant boundary...... U.S. public lands survey: range, township; section ..... Range, township; section line: protracted..... Power transmission line; pipeline..... Dam; dam with lock...... Cemetery; building..... Windmill; water well; spring..... Ruins; cliff dwelling..... Distorted surface: strip mine, lava; sand..... Contours: index; intermediate; supplementary.....

A pamphlet describing topographic maps is available on request UNITED STATES, TOPO, 1:100,000.

Watseka, IL-IN. 1984