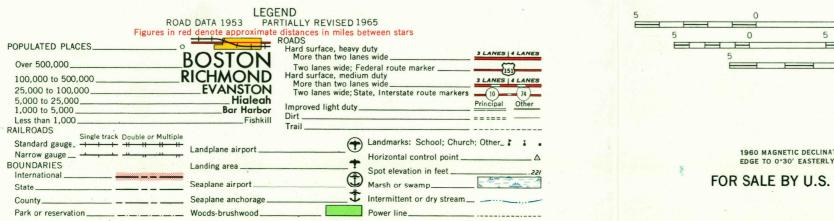
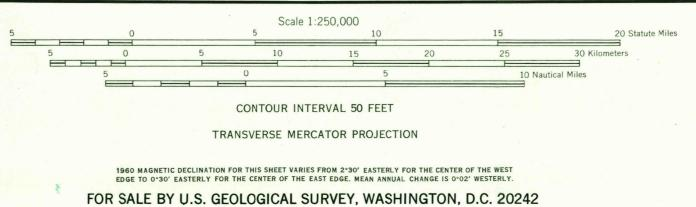


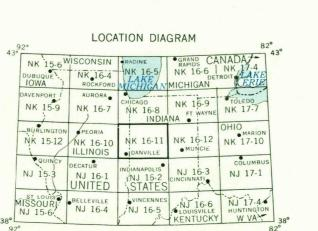
Prepared by the Army Map Service (AJBM), Corps of Engineers, U.S. Army, Washington, D.C. Compiled in 1954 by photogrammetric methods. Horizontal and vertical control by USGS. and USC&GS Aerial photography 1952. Photography field annotated 1953. Limited revision by U.S. Geological Survey 1965. 100,000-foot grids based on Indiana coordinate system, west and east zones, and Illinois coordinate system, east zone


10,000-meter Universal Transverse Mercator grid ticks, zone 16, shown in blue



Approximate road alinement









DANVILLE, ILLINOIS; INDIANA 1953 LIMITED REVISION 1965

4115