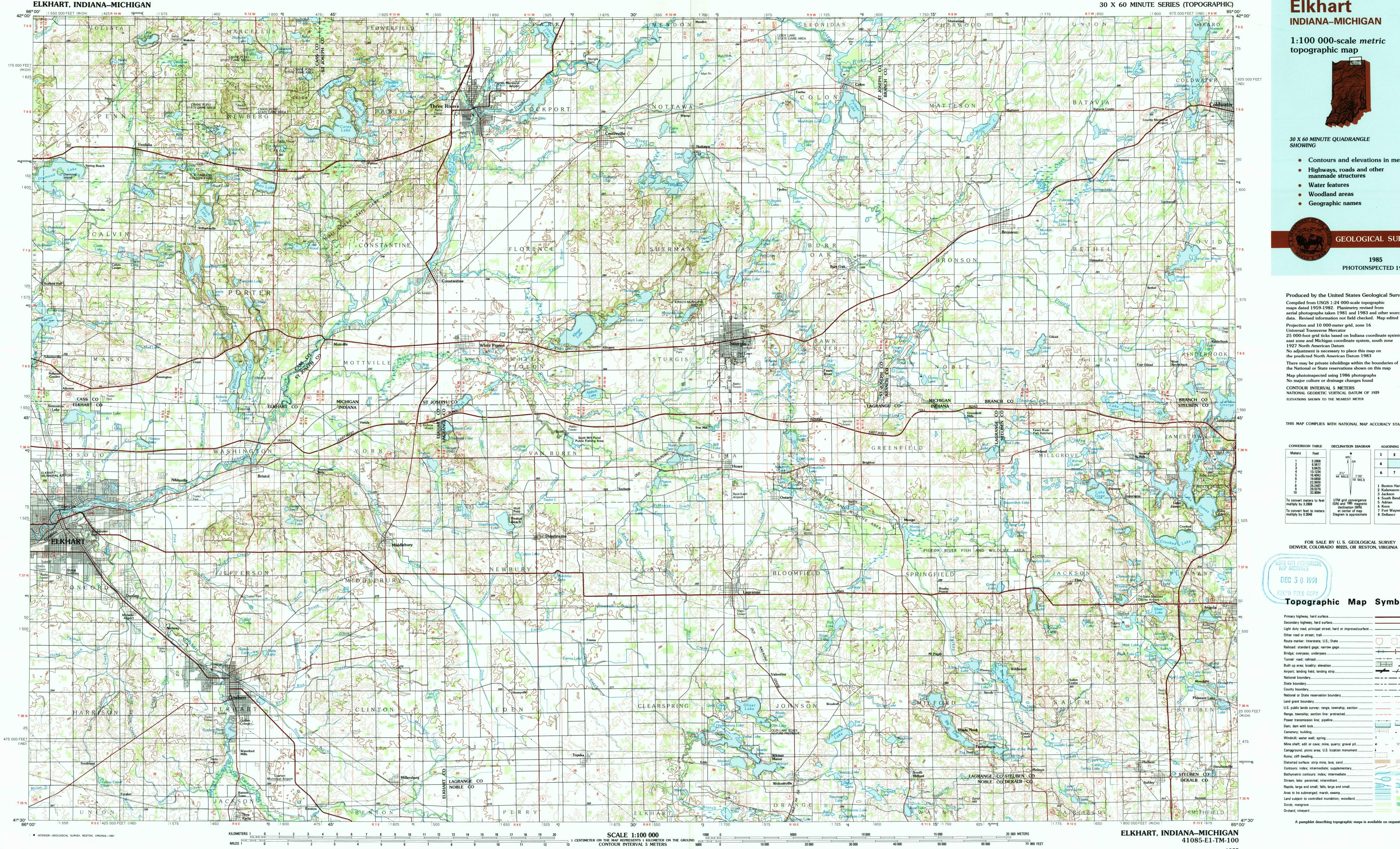
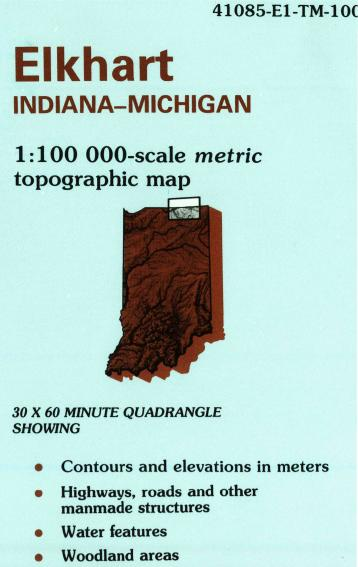
# ELKHART, INDIANA-MICHIGAN



41085-E1-TM-100

1985 PHOTOINSPECTED 1986

Airport; landing field; landing stri National boundary..... State boundary..... County boundary..... National or State reservation bou Land grant boundary..... U.S. public lands survey: range, Range, township; section line: p Power transmission line; pipeline Dam; dam with lock..... Cemetery; building..... Windmill; water well; spring..... Mine shaft; adit or cave; mine, o Campground; picnic area; U.S. loca Ruins; cliff dwelling..... Distorted surface: strip mine, lava Contours: index; intermediate; s Bathymetric contours: index; interr Stream, lake: perennial; intermitter Rapids, large and small; falls, large Area to be submerged; marsh, su



## GEOLOGICAL SURVEY

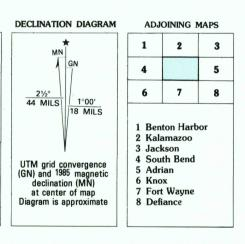
1985

**PHOTOINSPECTED 1986** 

Produced by the United States Geological Survey

- aerial photographs taken 1981 and 1983 and other source data. Revised information not field checked. Map edited 1985
- 25 000-foot grid ticks based on Indiana coordinate system east zone and Michigan coordinate system, south zone 1927 North American Datum
- the National or State reservations shown on this map

THIS MAP COMPLIES WITH NATIONAL MAP ACCURACY STANDARDS



### FOR SALE BY U.S. GEOLOGICAL SURVEY DENVER, COLORADO 80225, OR RESTON, VIRGINIA 22092

-	Symbol
e	
, hard or improved surface	
State	
rip	
bundary	_ · · ·
township; section	
le	
quarry; gravel pit ocation monument	
va; sand supplementary	
termediate	~~~~~~~~~~~~~~~~~~~~~~~~~~~~~~~~~~~~~~~
rge and small	
dation; woodland	

A pamphlet describing topographic maps is available on request