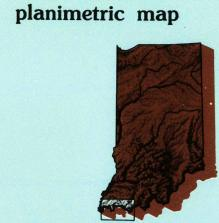


Evansville INDIANA-KENTUCKY


37087-E1-PL-100


INDIANA-KENTUCKY
1:100 000-scale



30 X 60 MINUTE QUADRANGLE SHOWING

- Elevations in meters
- Highways, roads and other
- manmade structures
- Water features
- Woodland areas



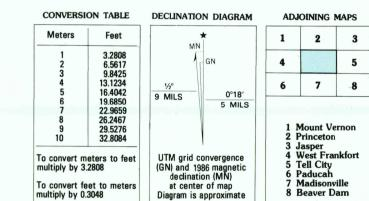


Produced by the United States Geological Survey
Compiled from USGS 1:24 000-scale topographic maps
dated 1952-1983 Planimetry revised from aerial
photographs taken 1982 and other source data
Revised information not field checked
Map edited 1986

Projection and 10 000-meter grid, zone 16
Universal Transverse Mercator
25 000-foot grid ticks based on Kentucky coordinate
system, south zone and Indiana coordinate system
west zone. 1927 North American Datum
To place on the predicted North American Datum 1983 move
the projection lines 4 meters south and 2 meters east
There may be private inholdings within the boundaries of
the National or State reservations shown on this map

NATIONAL GEODETIC VERTICAL DATUM OF 1929 ELEVATIONS SHOWN TO THE NEAREST METER

THIS MAP COMPLIES WITH NATIONAL MAP ACCURACY STANDARDS



FOR SALE BY U. S. GEOLOGICAL SURVEY, DENVER, COLORADO 80225 OR RESTON, VIRGINIA 22092

USGS NMD HISTORICAL MAP

JUN O 2 1986

Produce Man Symbols

Primary highway, hard surface
Secondary highway, hard surface
Light duty road, principal street, hard or improved surface
Broute marker: Interstate; U. S.; State
Bridge; overpass; underpass
Bridge; overpass; underpass
Built up area; locality; elevation
Built up area; locality; elevation
Briting field; landing strip
Vational boundary
State boundary
Bridge; overpass; underpass
Bridge; overpass
Bridge; overpass; underpass
Bridge; overpass; underpass

A pamphlet describing topographic maps is available on request