
38098-A1-TM-100


Great Bend KANSAS

1:100 000-scale metric topographic map



30 X 60 MINUTE QUADRANGLE SHOWING

- Contours and elevations
- in metersHighways, roads and other
- manmade structures
- Water features
- Water features
- Woodland areasGeographic names



1985
PHOTOINSPECTED 1985

Produced by the United States Geological Survey
Compiled from USGS 1:24 000-scale topographic maps
dated 1956-1983. Planimetry revised from aerial photographs
taken 1981 and other source data. Revised information not
field checked. Map edited 1985
Projection and 10 000-meter grid, zone 14,
Universal Transverse Mercator
25 000-foot grid ticks based on Kansas coordinate
system, south zone

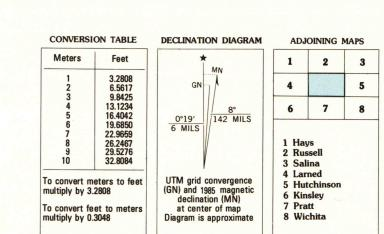
To place on the predicted North American Datum 1983, move the projection lines 1 meter north and 30 meters east

There may be private inholdings within the boundaries of the National or State reservations shown on this map Map photoinspected using 1985 photographs No major culture or drainage changes found CONTOUR INTERVAL 5 METERS NATIONAL GEODETIC VERTICAL DATUM OF 1929

ELEVATIONS SHOWN TO THE NEAREST METER

1927 North American Datum

THIS MAP COMPLIES WITH NATIONAL MAP ACCURACY STANDARDS



FOR SALE BY U.S. GEOLOGICAL SURVEY
DENVER, COLORADO 80225, OR RESTON, VIRGINIA 22092

USGS NMD HISTORICAL MAR

SEP 19 1990

REC'D FILE COP

Topographic Map Symbols

Primary highway, hard surface...... Secondary highway, hard surface..... Light duty road, principal street, hard or improved surface Other road or street; trail..... Route marker: Interstate; U.S.; State Railroad: standard gage; narrow gage..... Bridge; overpass; underpass...... Tunnel: road; railroad..... • 155 Built up area; locality; elevation Airport; landing field; landing strip...... ______ -----County boundary..... National or State reservation boundary...... _ . _ . _ . _ . _ . _ . _ . _ . Land grant boundary..... Cemetery; building..... Windmill; water well; spring...... Mine shaft; adit or cave; mine, quarry; gravel pit...... ▼ ≻ 🛠 💢 Campground; picnic area; U.S. location monument...... 👗 🛣 Ruins; cliff dwelling...... Distorted surface: strip mine, lava; sand....... Contours: index; intermediate; supplementary...... Bathymetric contours: index; intermediate Stream, lake: perennial; intermittent....... Rapids, large and small; falls, large and small....... Area to be submerged; marsh, swamp.....

A pamphlet describing topographic maps is available on request

Land subject to controlled inundation; woodland....

Scrub; mangrove Orchard; vineyard

PHOTOINSPECTED 1985