37100-A1-PL-100

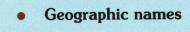
Liberal KANSAS-OKLAHOMA


1:100 000-scale planimetric map



30 X 60 MINUTE QUADRANGLE SHOWING

- Elevations in meters
- Highways, roads and other manmade structures
- Water features
- Woodland areas





Produced by the United States Geological Survey Compiled from USGS 1:24 000-scale topographic maps dated 1963-1983. Planimetry revised from aerial photographs taken 1981 and other source data. Revised information not field checked. Map edited 1985

Projection and 10 000-meter grid, zone 14, Universal Transverse Mercator 25 000-foot grid ticks based on Kansas coordinate system, south zone


1927 North American Datum To place on the predicted North American Datum 1983, move the projection lines 1 meter north and 36 meters east There may be private inholdings within the boundaries of the National or State reservations shown on this map

NATIONAL GEODETIC VERTICAL DATUM OF 1929 ELEVATIONS SHOWN TO THE NEAREST METER

THIS MAP COMPLIES WITH NATIONAL MAP ACCURACY STANDARDS

Meters	Feet	† MN	1	2	3
1 2	3.2808 6.5617	GN	4		5
3	9.8425		-		
4	13.1234	g°	6	7	8
5	16.4042	0°54' 160 MILS			
6	19.6850	16 MILS			
7	22.9659				
8	26.2467		1 Ulv	SSPS	
	29.5276	l V		ige City	
10	32.8084	\ \ \ \ \ \ \ \ \ \ \ \ \ \ \ \ \ \ \	3 Kin		
To convert meters to feet multiply by 3.2808 To convert feet to meters multiply by 0.3048		UTM grid convergence (GN) and 1985 magnetic declination (MN) at center of map Diagram is approximate	4 Hugoton 5 Protection 6 Guymon 7 Beaver 8 Buffalo		

FOR SALE BY U.S. GEOLOGICAL SURVEY DENVER, COLORADO 80225, OR RESTON, VIRGINIA 22092



Topographic Map Symbols Light duty road, principal street, hard or improved surface Other road or street; trail.....

Route marker: Interstate; U.S.; State 155 ... -----

County boundary..... National or State reservation boundary...... Land grant boundary..... U.S. public lands survey: range, township; section

Dam; dam with lock...... Cemetery; building......

Windmill; water well; spring...... Mine shaft; adit or cave; mine, quarry; gravel pit...... ► × ×

Ruins; cliff dwelling.....

~ ~ Rapids, large and small; falls, large and small...... Area to be submerged; marsh, swamp.....

A pamphlet describing topographic maps is available on request