

Prepared by the Army Map Service (KCSX), Corps of Engineers, U. S. Army, Washington, D.C. Compiled in 1955 by photogrammetric methods. Horizontal and vertical control by USGS, USC&GS and CE. Map field checked, 1956. 100,000-foot grids based on Kansas coordinate system, south and north zones and Missouri coordinate system, west zone

10,000-meter Universal Transverse Mercator grid ticks, zone 15, shown in blue

Figures in	LEGEND ROAD DATA 1 red denote approximate dista
POPULATED PLACES Over 500,000 LOS A	NGELES M
100,000 to 500,000 25,000 to 100,000 5,000 to 25,000 1,000 to 5,000 Less than 1,000	GALVESTON Laramie Grand Coulee
RAILROADS Standard gauge Narrow gauge BOUNDARIES	Landplane airport
International	Seaplane airport Orchard Woods-brushwood

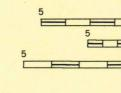
1956 tances in miles between stars DADS Hard surface, heavy duty More than two lanes wide ______ Two lanes wide; Federal route marker __ Hard surface, medium duty More than two lanes wide ______ Two lanes wide; State route marker _____ Imporqued light duty mproved light duty _____ Jnimproved dirt _____ rail _ •

Road interchange, access _ Landmarks: School; Church; Other_1 1 . Spot elevation in feet ______.221
Marsh or swamp _____ Marsh or swamp Intermittent or dry stream -----

ANES 4 LANES

3 LANES 4 LANES

_ ____(1)____




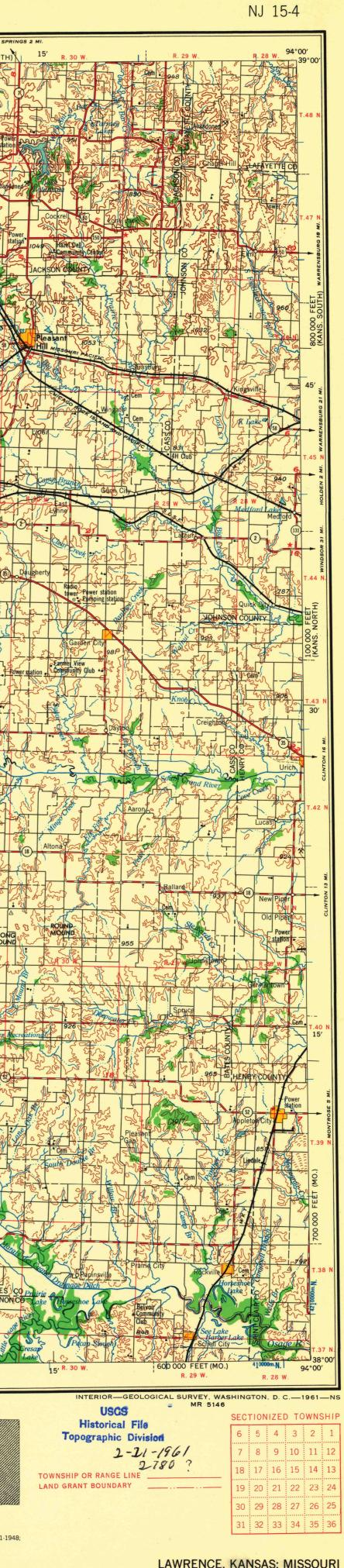


1.00	0 5	1:250,000		15	20 Statute Mile
	0 5 10	15	20	25	30 Kilometers
	0 5		10		15 Nautical Miles
	CONTOUR IN WITH SUPPLEMENTARY CON	TERVAL 100 FEET	OT INTERVAL		.
	TRANSVERSE ME	RCATOR PROJECTI	ON		

1960 magnetic declination for this sheet varies from 9°00' easterly for the center of the west edge to 7°30' easterly for the center of the east edge. Mean annual change is 0°01' westerly.

LOCATION DIAGRAM FOR NJ 15-4									
	GRAND ISLAND NK 14-11 NEB	NK 14-12 RASKA	NEBRASKA CITY NK 15-10	IOWA • NK 15-11	NK 15-12 ILLINOIS				
	NJ 14-2 BELOIT	NJ 14-3 Manhattan •	NJ 15-1 KANSAS CITY	NJ 15-2 MOBERLY	QUINCY NJ 15-3				
	NJ 14-5 GREAT BEND	NJ 14-6 KANSAS HUTCHINSON	NJ 15-4	NJ 15-5 JEFFERSON CITY MISSOURI	NJ 15-6				
	PRATT NJ 14-8	WICHITA NJ 14-9	NJ 15-7	NJ 15-8 Springfield	•rolla NJ 15-9				
	NJ 14-11	OKLAHOMA •ENID NJ 14-12	NJ 15-10	NJ 15-11 HARRISON ARKA	NJ 15-12				





R J'UBB 10:10

LAWRENCE, KANSAS; MISSOURI