
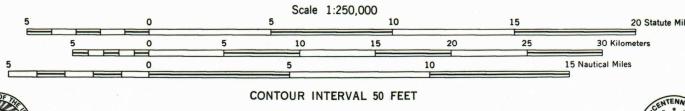


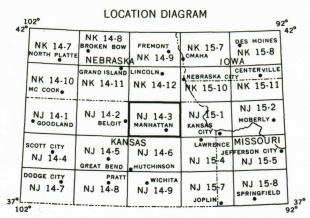
Transverse Mercator Projection. 10,000-meter Universal Transverse Mercator grid, zone 14. 100,000-foot grid ticks based on Kansas north coordinate system. 1927 North American datum. To place on the predicted North American Datum 1983 move the projection lines 3 meters north and 26

Areas covered by dashed light-blue pattern are subject to controlled Location of geodetic control established by government agencies is shown on corresponding 1:250,000-scale Geodetic Control Diagram There may be private inholding within the boundaries of National or State reservations shown on this map






1965 MAGNETIC DECLINATION FROM TRUE NORTH VARIES FROM 9½° (170 MILS) EASTERLY FOR THE CENTER OF THE WEST EDGE TO 8½° (150 MILS) EASTERLY FOR THE CENTER OF THE EAST EDGE FOR SALE BY U.S. GEOLOGICAL SURVEY, DENVER, COLORADO 80225, OR RESTON, VIRGINIA 22092 AUG 3 1 1997





TOWNSHIP OR RANGE LINE _____

LAND GRANT BOUNDARY



MANHATTAN, KANSAS 1955 REVISED 1969

