

FORD COUNTY

CLARK COUNT

KIOWA COUNTY

GARLOAF

Harper Ranch Or

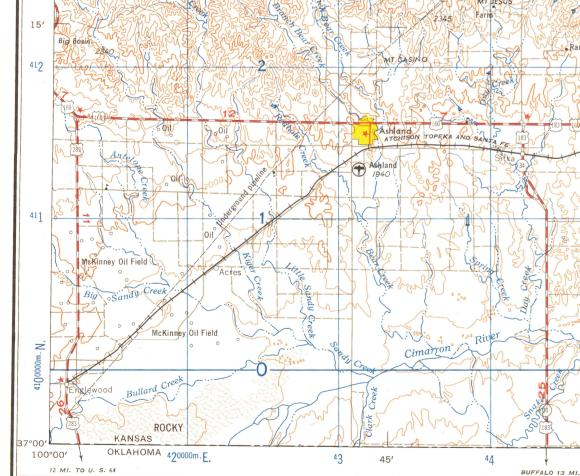
1830

CLARK COUNTY

45

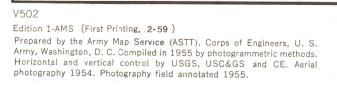
2515

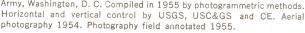




RD COUNTY

LARK COUNT





	LE
Figures in	ROAD red denote approxim
POPULATED PLACES 0	
Over 500,000LOS	ANGELE
100,000 to 500,000	
25,000 to 100,0005,000 to 25,000	GALVESTC
1,000 to 5,000 Less than 1,000	Grand Cou
RAILROADS Single track Double or Multiple	
Standard gauge	Landplane airport
BOUNDARIES	Landing area
International	Seaplane airport
County	Seaplane anchorage

Park or reservation _____ Woods-brushwood _____

LEGEND D DATA 1955 ximate distances in miles between stars ROADS Hard surface, heavy duty More than two lanes wide _____ Two lanes wide; Federal route marker ____ Hard surface, medium duty More than two lanes wide _____ Two lanes wide; State route marker _____ IA ON mie ulee Improved light duty_ nimproved dirt ____ alley Spot elevation in feet ______,227

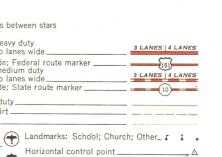
_ Marsh or swamp____

Power line

_ Intermittent or dry stream _ ____

COMANCHE COUNTY

HARPER COUNTY WOODS COUNTY 30' 46

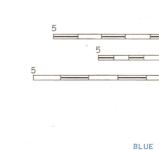


2085

47

ste solle

Creek



15′ 48

12 MI. TO U. S. 64

1925

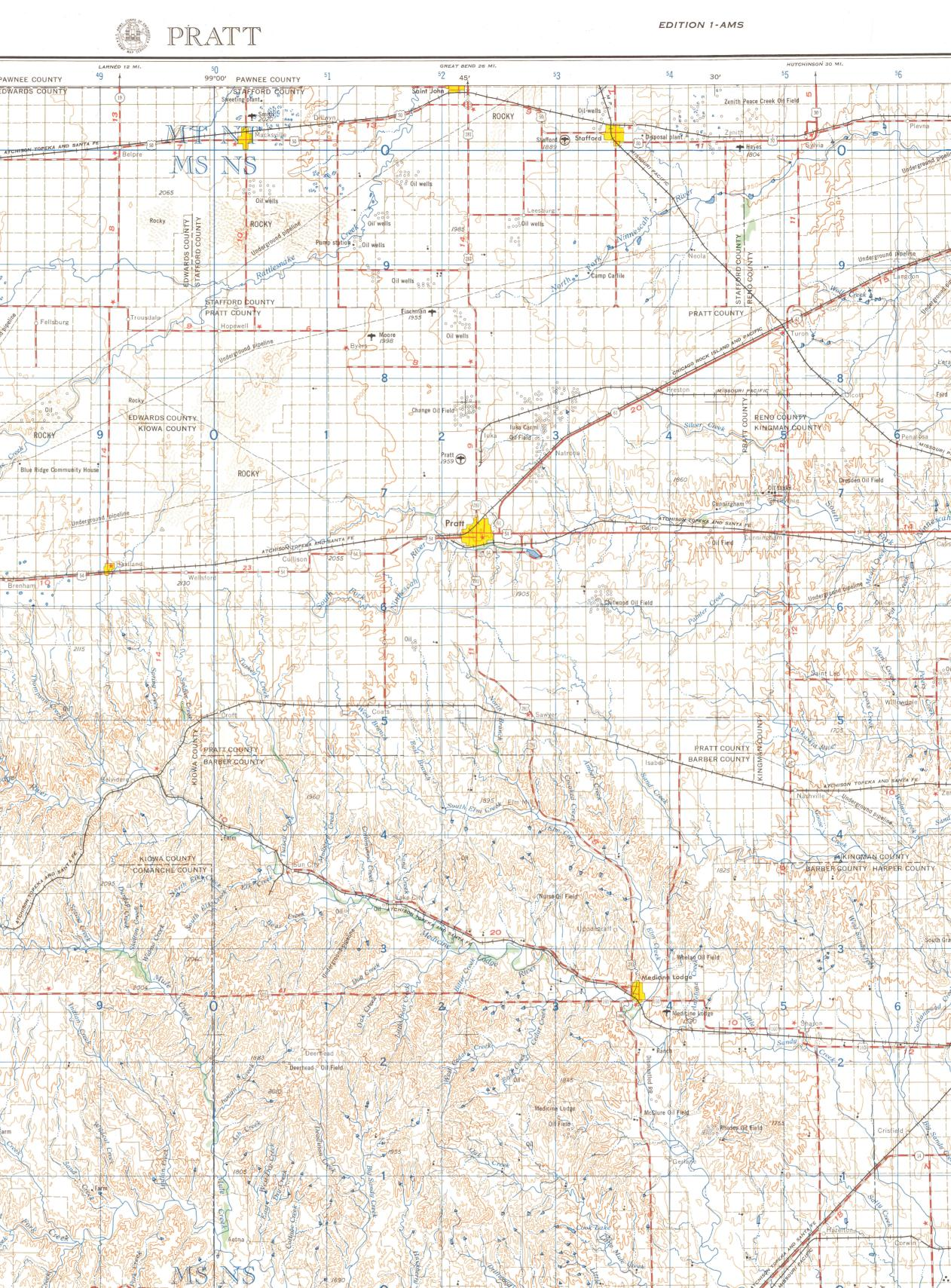
RANSAS

OKLÁHOMA


USERS NOTING ERRORS OR OMISSIONS ON THIS MAP ARE URGED TO MARK HEREON AND FORWARD DIRECTLY TO COMMANDING OFFICER, ARMY MAP SERVICE, WASHINGTON, D. C. MAPS SO FORWARDED WILL BE RETURNED OR REPLACED IF DESIRED.

8





PIC 25 MANCHE COUNTY 7700 200 ~	CSIDEN -			CW MINI	AXX XM	PSI
MA 49 WOODS CO 99°00'	51	⁵ 2 45'	53 ×		30' 1 ALVA 23 MI.	55
Scale 1:250,000	15	20 Statute Miles		104°	tion diagram f	FOR NJ
0 5 10 15	20 25	30 Kilometers		LIMON GOO	V 14-1 NJ 14-2 BELOIT	NJ 14
CONTOUR INTERVAL 50 FEE	Л	US	GEOLOGICAL SURVEY	COLORADO NJ NJ 13-6 LAMAR	NJ 14-5	NSAS NJ 14 HUTCHINS
TRANSVERSE MERCATOR PROJEC	RSE MERCATOR GRID. ZONE 14		DEC 15 2011		PRATT 14-7 NJ 14-8	•WICH NJ 14-
THE LAST FOUR DIGITS OF THE GRID NUMBERS ARE OF 1955 MAGNETIC DECLINATION FOR THIS SHEET VARIES FROM 11°15' EASTERL EDGE TO 10°15' EASTERLY FOR THE CENTER OF THE EAST EDGE. MEAN ANNI	Y FOR THE CENTER OF THE WEST			ONJ 13-12 NJ 1	WOODWARD	•NJ 14-
HEEPS NOTING EDDODE OD ONISSIANS ON THIS WAD ADS HORED TO WARK HEDEON AND FO			RESTON, VIRGINIA	× NI 13-3 NI	14-1 NI 14-2	NI 14-



2) Kiowa; 1375

-0-

56

