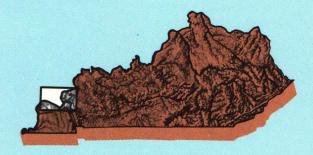
Paducah
KENTUCKY
ILLINOIS
1:100 000-scale metric


topographic map



37088-A1-TM-100

30 X 60 MINUTE QUADRANGLE SHOWING

- Contours and elevations
- in meters
- Highways, roads and other manmade structures
- Water features
- Woodland areas
- Geographic names



Produced by the United States Geological Survey

Compiled from USGS 1:24 000-scale topographic maps dated
1954–1982. Planimetry revised from aerial photographs taken
1979–1982 and other source data. Revised information not field
checked. Map edited 1986

Projection and 10 000-meter grid, zone 16: Universal Transverse Mercator
25 000-foot grid ticks based on Kentucky coordinate system, south zone, and Illinois coordinate system, east and west zones
1927 North American Datum
To place on the predicted North American Datum 1983 move the projection lines 4 meters south and 4 meters east

There may be private inholdings within the boundaries of the National or State reservations shown on this map


CONTOUR INTERVAL 20 METERS SUPPLEMENTARY CONTOUR INTERVAL 10 METERS NATIONAL GEODETIC VERTICAL DATUM OF 1929 ELEVATIONS SHOWN TO THE NEAREST METER

THIS MAP COMPLIES WITH NATIONAL MAP ACCURACY STANDARDS

Meters	Feet	*	1	2	
1 2	3.2808 6.5617	GN.	4		
3	9.8425			_	
5	13.1234 16.4042	10	6	7	,
6	19.6850	0°54'   18 MILS			
7	22.9659	16 MILS			
8	26.2467	1 \//	1 C	arbondal	e
9	29.5276	W	2 W	est Fran	kfor
10	32.8084	V .	_	vansville	KIOI
To convert meters to feet multiply by 3.2808 To convert feet to meters multiply by 0.3048		UTM grid convergence (GN) and 1986 magnetic declination (MN) at center of map Diagram is approximate	4 Cape Girardeat 5 Madisonville 6 Sikeston 7 Murray 8 Hopkinsville		

FOR SALE BY U. S. GÉOLOGICAL SURVEY DENVER, COLORADO 80225, OR RESTON, VIRGINIA 22092 AND U. S. TENNESSEE VALLEY AUTHORITY, CHATTANOOGA, TENN. 37401 OR KNOXVILLE, TENN. 37902

## Topographic Map Symbols



A pamphlet describing topographic maps is available on request
THUR H. ROBINSON MAP LITEARY

SET

University of Wisconsin-Madison

1 - 1987

U.S. Regional BOO6 - 9/8

Depository Copy