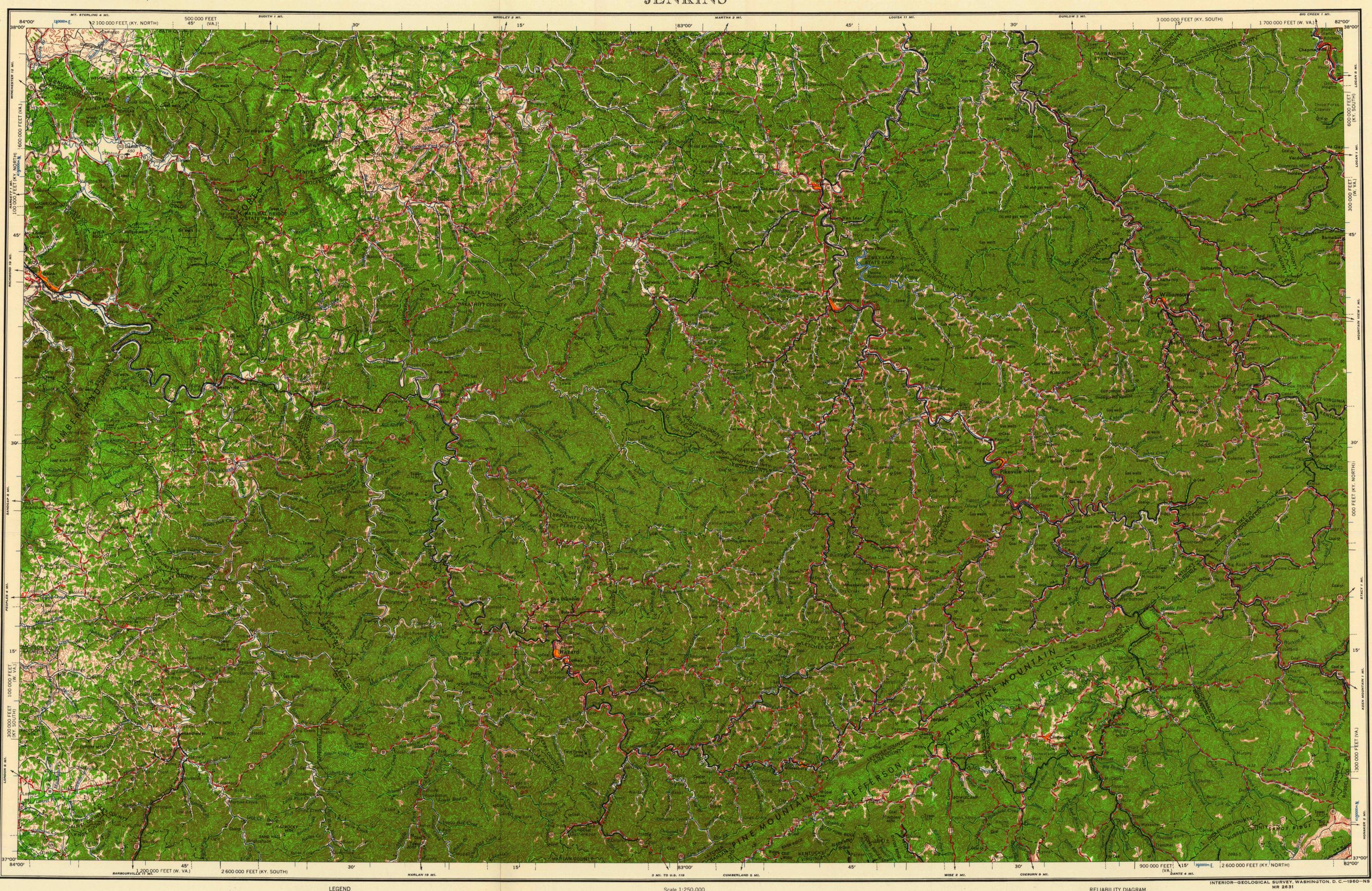
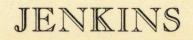
## EASTERN UNITED STATES 1:250,000



Prepared by the Army Map Service (TV), Corps of Engineers, U.S. Army, Washington, D.C. Compiled in 1957 from: United States Quadrangles, 1:24,000 and 1:62,500, U.S. Geological Survey, 1916-54; Kentucky and West Virginia Quadrangles, 1:25,000, Army Map Service, 1950-54. Planimetric detail revised by photo-planimetric methods. Control by USGS, USC&GS, CE, USFS, TVA, University of Kentucky, Consolidated Coal Company, and Clinchfield Coal Corporation. Map field checked 1957. 100,000-foot grids based on Kentucky coordinate system, south and north zones, Virginia coordinate system, south zone, and West Virginia coordinate system, south zone 10,000-meter Universal Transverse Mercator grid ticks, zone 17, shown in blue

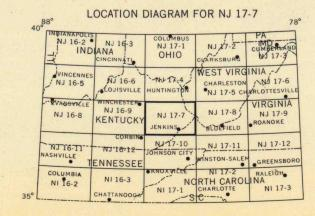
		HARLAN 19 MI.
POPULATED PLACES o Over 500,000	BOSTON BICHMOND EVANSTON Hialeah Bar Harbor	
RAILROADS Single track Double or Multiple Standard gauge Narrow gauge BOUNDARIES International State County Park or reservation		Landmarks: School; Church; Other_ 1 1     Horizontal control point A     Spot elevation in feet 22/     Marsh or swamp A     Navigable stream




			Scale 1:25	50,000				
5	0	5	5		and the second	15	20 Statute Miles	
5	0	5	10	15	20	25	30 Kilometers	
			5	10			15 Nautical Miles	
		CONTO	UR INTER	VAL 100 FEET				
	1.	TRANSVERS	SE MERCA	TOR PROJECT	ION			

1

1955 MAGNETIC DECLINATION FOR THIS SHEET VARIES FROM 0°15' WESTERLY FOR THE CENTER OF THE WEST EDGE TO 2°0' WESTERLY FOR THE CENTER OF THE EAST EDGE. MEAN ANNUAL CHANGE IS NEGLIGIBLE. FOR SALE BY U.S. GEOLOGICAL SURVEY, WASHINGTON 25, D.C.







orical File

Topographic Division



100

JENKINS, KY.; VA.; W. VA.

20

MAY