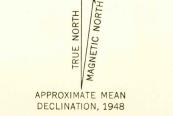


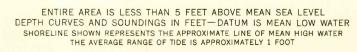
aerial photographs taken 1948 Hydrography from surveys dated 1950 Land lines from USGS.Bayou Blanc quadrangle 1:31680, 1945

Polyconic projection. 1927 North American datum 10,000-foot grid based on Louisiana coordinate system, south zone

Dashed land lines indicate approximate location

1000-meter Universal Transverse Mercator grid ticks, zone 15, shown in blue

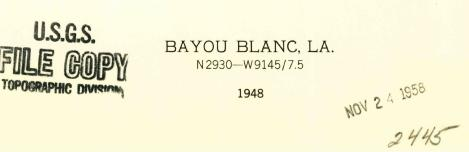




1 KILOMETER

THIS MAP COMPLIES WITH NATIONAL MAP ACCURACY STANDARDS

FOR SALE BY U. S. GEOLOGICAL SURVEY, WASHINGTON 25, D. C. AND BY THE STATE OF LOUISIANA, DEPARTMENT OF PUBLIC WORKS, BATON ROUGE 4, LOUISIANA A FOLDER DESCRIBING TOPOGRAPHIC MAPS AND SYMBOLS IS AVAILABLE ON REQUEST



State Route