

10000-foot grid based on Massachusetts(Mainland) coordinate system 1000-meter Universal Transverse Mercator grid ticks,


II

APPROXIMATE MEAN DECLINATION, 1953

zone 19, shown in blue

150


Massachusetts turnpike added 1958



Contour interval 10 feet


Datum is mean sea level

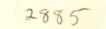
THIS MAP COMPLIES WITH NATIONAL MAP ACCURACY STANDARDS FOR SALE BY U. S. GEOLOGICAL SURVEY, WASHINGTON 25, D. C. A FOLDER DESCRIBING TOPOGRAPHIC MAPS AND SYMBOLS IS AVAILABLE ON REQUEST

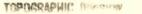


N4207.5-W7152.5/7.5

1953







U.S.G.S.

FILE GOPY