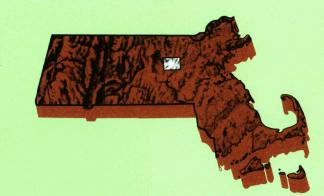


Hudson MASSACHUSETTS


1:25 000-scale metric topographic map



42071-D5-TM-025

7.5 X 15 MINUTE QUADRANGLE

- SHOWINGContours and elevations
- Highways, roads and other
- manmade structures
- Water features
- Woodland areas
- Geographic names




Produced by the United States Geological Survey Control by USGS, NOS/NOAA, and Commonwealth of Massachusetts agencies

Compiled by photogrammetric methods from aerial photographs taken 1980. Field checked 1981. Map edited 1988
Supersedes Clinton 1965 and Hudson 1966
1:25,000-scale maps
Projection and 1000-mater grid, zone 19

Projection and 1000-meter grid, zone 19
Universal Transverse Mercator
10,000-foot grid ticks based on Massachusetts coordinate system, mainland zone. 1927 North American Datum
To place on the predicted North American Datum 1983, move the projection lines 6 meters south and
40 meters west as shown by dashed corner ticks
There may be private inholdings within the boundaries of the National or State reservations shown on this map


CONTOUR INTERVAL 3 METERS
NATIONAL GEODETIC VERTICAL DATUM OF 1929
CONTROL ELEVATIONS SHOWN TO THE NEAREST 0.1 METER
OTHER ELEVATIONS SHOWN TO THE NEAREST 0.5 METER

THIS MAP COMPLIES WITH NATIONAL MAP ACCURACY STANDARDS
FOR SALE BY U.S. GEOLOGICAL SURVEY





Topographic Map Symbols



NMD HISTORICAL
ARCHIVES
A pamphlet describing topographic maps is available on request 1 6 1996