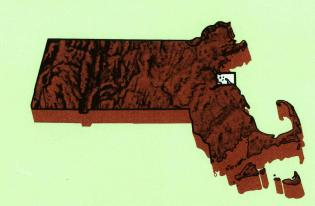


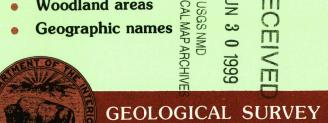
Hull **MASSACHUSETTS**

> 1:25 000-scale metric topographic map



7.5 X 15 MINUTE QUADRANGLE SHOWING

- Contours and elevations
- in meters Highways, roads and other
- manmade structures
- Water features
- Woodland areas



1997


Produced by the United States Geological Survey
Derived from imagery taken 1978 and other sources. Photoinspected using imagery dated 1997; no major culture or drainage changes observed. Survey control current as of 1979
Boundaries, other than corporate, revised 1998

North American Datum of 1927 (NAD 27). Projection and 1000-meter grid: Universal Transverse Mercator, zone 19 10 000-foot ticks: Massachusetts coordinate system, mainland zone North American Datum of 1983 (NAD 83) is shown by dashed corner ticks. The values of the shift between NAD 27 and NAD 83 for 7.5-minute intersections are obtainable from National Geodetic Survey NADCON software Selected hydrographic data compiled from NOS charts 13269 (1980), 13270 (1982), and 13272 (1982)
This information is not intended for navigational purposes

There may be private inholdings within the boundaries of the National or State reservations shown on this map Bumkin Island, the Brewster Islands, Calf Island, Little Calf Island, and Green Island under jurisdiction of Hull Town

CONTOUR INTERVAL 3 METERS

NATIONAL GEODETIC VERTICAL DATUM OF 1929
CONTROL ELEVATIONS SHOWN TO THE NEAREST 0.1 METER
OTHER ELEVATIONS SHOWN TO THE NEAREST 0.5 METER
DEPTH CURVES AND SOUNDINGS IN METERS
DATUM IS MEAN LOWER LOW WATER
THE RELATIONSHIP BETWEEN THE TWO DATUMS IS VARIABLE
THE MEAN RANGE OF TIDE IS APPROXIMATELY 2.8 METERS





Topographic Map Symbols

Primary highway, hard surface Secondary highway, hard surface . Light-duty road, hard or improved surface . . Unimproved road; trail Route marker: Interstate; U. S.; State ... Railroad: standard gage; narrow gage ... Bridge; drawbridge . Footbridge; overpass; underpass ... Built-up area: only selected landmark buildings shown House; barn; church; school; large structure ... Civil township, precinct, district . Incorporated city, village, town . . . National or State reservation; small park . Land grant with monument; found section corner ... U. S. public lands survey: range, township; section _____ Fence or field line ... Power transmission line, located tower . Dam; dam with lock . . . Cemetery; grave Campground; picnic area; U. S. location monument . Windmill; water well; spring . . . Mine shaft; prospect; adit or cave ... Contours: index; intermediate; supplementary; depression . . Distorted surface: strip mine, lava; sand . . . Bathymetric contours: index; intermediate . Perennial lake and stream; intermittent lake and stream . Rapids, large and small; falls, large and small ... Submerged marsh; marsh, swamp ... Land subject to controlled inundation; woodland .

A pamphlet describing topographic maps is available on request FOR SALE BY U.S. GEOLOGICAL SURVEY P.O. BOX 25286, DENVER, COLORADO 80225

Scrub; mangrove ... Orchard; vineyard . . .