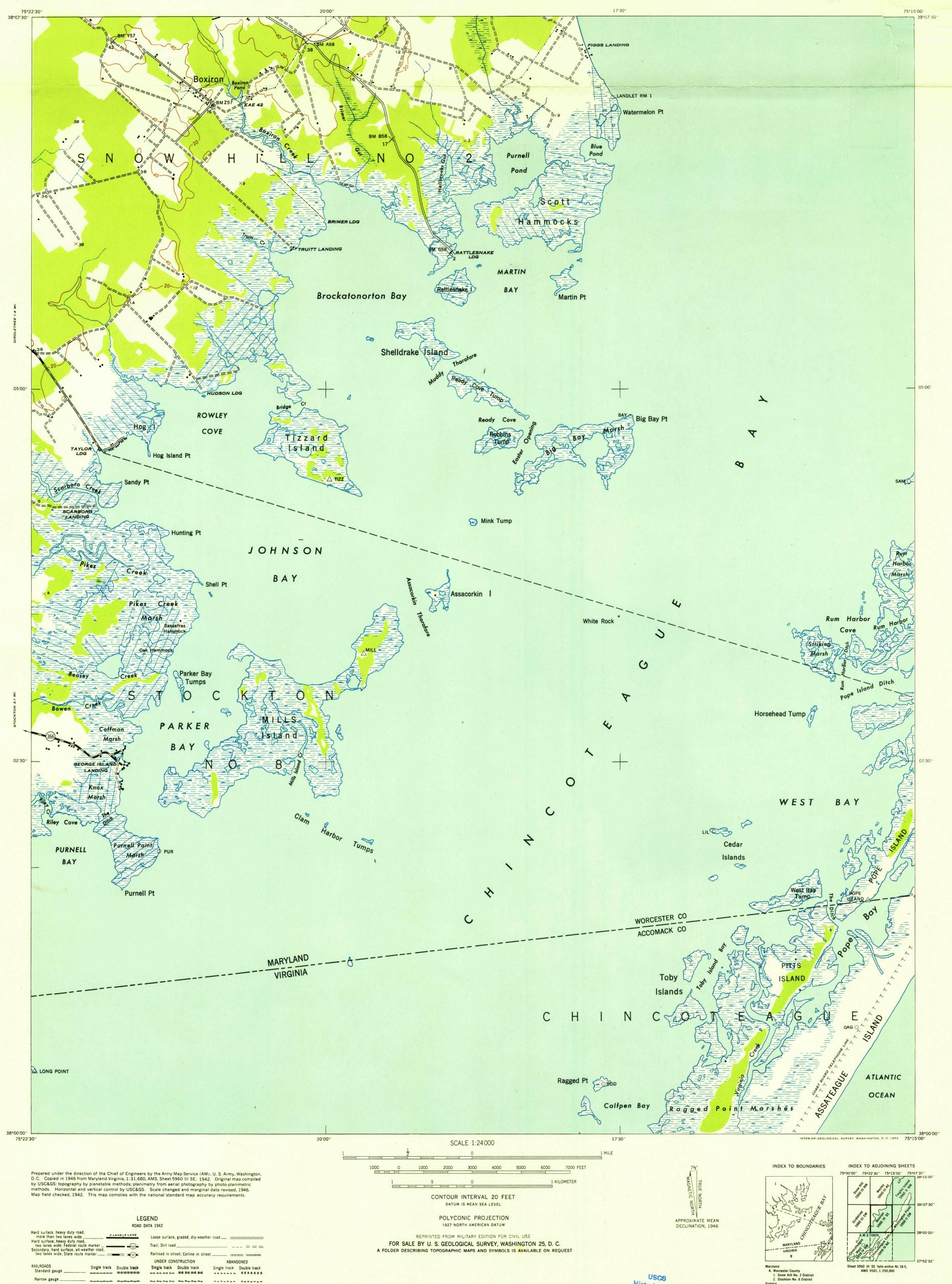

BOXIRON



MARYLAND




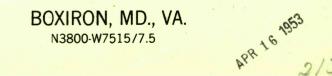
Hard surface, heavy duty road, a temperature than two lanes wide two lanes wide; Federal route marker Secondary, hard surface, all-weather road, two lanes wide; State route marker			Loose surface, graded, dry-weather road Trail; Dirt road = = = Railroad in street; Carline in street ABANDONED			
RAILROADS Standard gauge Narrow gauge	- +++++++			Double track	Single track	
Single track carline BOUNDARIES International	- +++++++++++++++++++++++++++++++++++++	+++++++++++++++++++++++++++++++++++++++	Double track ca	rline	ake 6	*****
State County (with monument) County subdivision		- Bench marl	on station	Dam	7	Rapids
Reservation Military reservation		- Woods	hwood	Large rapids a Swamp, mars	-	Falls
School; Church Cemetery Churchyard	_ [<u>∓]</u>		00000	-		**



7°52'30''

Sheet 5950 III SE falls within NJ 18-5, AMS V501, 1: 250,000





2130