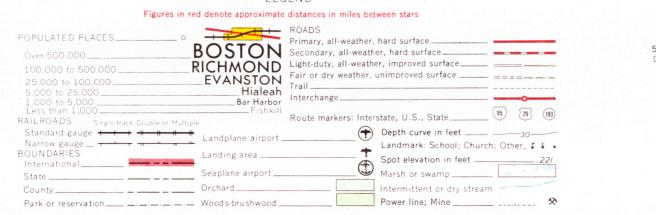
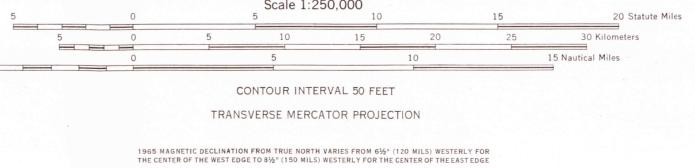


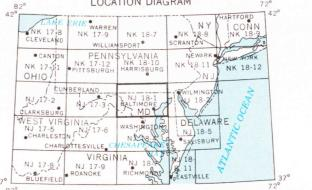
10,000-meter Universal Transverse Mercator grid ticks, zone 18, shown

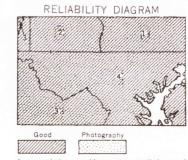
Location of geodetic control established by government agencies is shown on corresponding 1:250,000-scale Geodetic Control Diagram





FOR SALE BY U.S. GEOLOGICAL SURVEY, WASHINGTON, D.C. 20242





Large scale topographic maps, controlled ground survey, 1908-49. Planimetry revised from: 1-1947; 2-1949; 3-1950-51; 4-1952-53 aerial photography. BALTIMORE, MD., PA.; VA.; W. VA. 1957 REVISED 1969